




View towards lighthouse from Lot 1



Zoomed view towards lighthouse from Lot 1





View of dwelling within 398 Coopers Shoot Road from the centre of Lot 1

398 Coopers Shoot Road



View from the centre of Lot 1 looking south-west



View towards lighthouse from lower slopes of Lot 1




Image showing the floor level of the dwelling within 398 Coopers Shoot Road raised approximately 1200mm above ground level



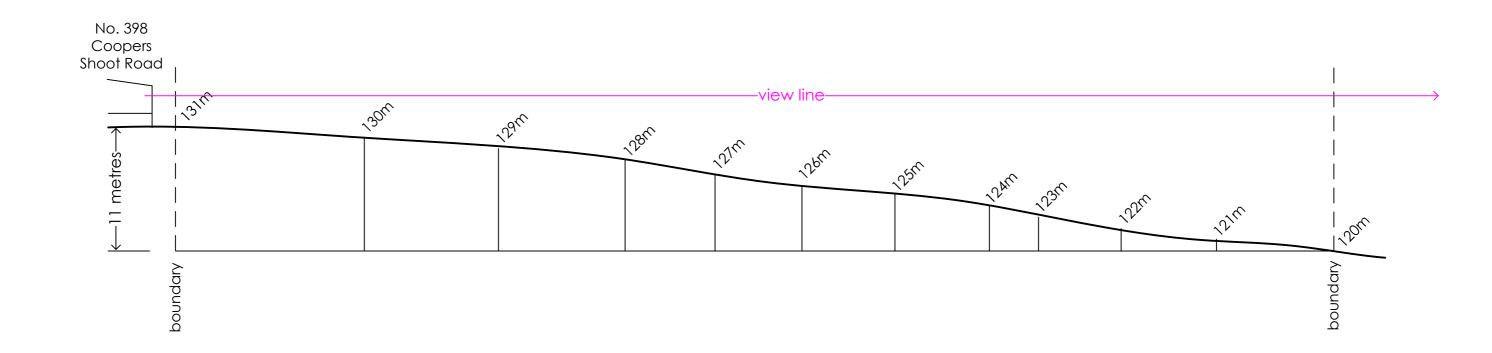


Image showing the fall of Lot 1 over the view line depicted in Sheet 03

