Moving Byron Public Transport Workshop

Date: 13 November 2023 Time: 1pm	Venue: Rm 2 & 3, Community College, Mullumbimby
Workshop Lead: Cr Mark Swivel	Minutes: Shelley Flower

Document attachments:

Workshop Agenda (E2023/116886) TfNSW Presentation (E2023/119957)

Busways

Email from Ian Day, Northern Rivers Buslines, received post workshop (E2023/119348)

Present:

Moving Byron Advisory Committee Members and Community Representatives: Cr. Mark Swivel, Cr Peter Westheimer, Cr Cate Coorey, Cr Duncan Dey, Margaret Robertson, Ian Pickles, Basil Cameron, Geoff Meers, David Michie.

Council: Phil Holloway (until 2.45pm), Sam Frumpui, Shelley Flower, Honey Ayres.

TfNSW: Vicky Sisson, Chengjun Li (CJ) and Penny Sutton.

Transport Operators: Jason Pitt and Jason Erickson (Byron Bay Taxis & Limousines), Alexander Bosin (Byron Bay Kombis), Ian Day (Northern Rivers Buslines), Kellie Creighton (Ballina Buslines), Brendan Pender and Gavin Hutchins (Blanches/BVC Bus Services).

No.	Item	
1.	Workshop opened	
1.	 Introduction and acknowledgement of country Attendee introductions 	
2.	TfNSW presentation (attached)	
3.	Summary of key themes	
	 a) On-demand services Recommend trial Use smaller vehicles, rather than large buses Open to all operators (uber, taxi, kombis, buses, etc) Integrate with other transport types Government support to provide technology platform (app) b) Park and ride facilities Locate outside town centre and near transport facilities (e.g. Cavanbah Centre, rail trail) Shuttle bus to/from major centres or high use routes (possibly free) 	
	- Provision of enhanced PT facilities (e.g. Byron bus interchange, transport hubs, etc)	
	 c) Review of bus services Improve services during peak periods (holidays, weekends, etc) Possibly include airports Efficient use of existing vehicles (often idle at peak times) Inter-regional services, particularly to Tweed and Ballina, based off Tier 1 trunk routes (refer email received from Ian Day post workshop) Provide services for both tourists and locals Investigate customer needs / undertake travel study with funding support from TfNSW 	
	 (e.g. 16 Cities program) d) Customer support Improved Trip Planner technology (upgrade expected in Jan 2024) Phone based customer service Better communication of information to public 	
	e) Multi-modal transport - HOV (high occupancy vehicle) traffic lanes	

No.	Item
	- Storage of bicycles/surfboards on front of buses
	 Use of rail line and/or Ewingsdale Road TfNSW e-scooter trial
	Time Time Consider Line.
	f) Constraints
	- accessible infrastructure (e.g. kerb ramps, footpaths, etc)
	 bus infrastructure (e.g. pullover bays, timetables, EV charging stations, etc) poor road quality
	- vehicle congestion
	- pedestrian congestion
	- current low passenger numbers preventing operators expanding services (i.e. no profit)
	- lack of parking in town centres
	g) Electric Vehicles
	- Minimal discussion but supported by Byron Bay Kombis
	- Blanches/BVC have trialled 2 x EV buses in Ballina
4.	Roundtable discussion summary
٠.	Noundtable discussion summary
	Transport Operators
	Blanches / BVC
	47 buses in fleet
	Planning a review of bus services
	Missing link between Byron and Tweed shires (e.g. Pottsville, Kingscliff TAFE, Murbah)
	 Use of transport hubs for transfers and on-demand services in recently completed Coffs Harbour project (included review of school services)
	Happy to work with other operators to synchronise services
	Accessibility issues at existing bus stops (e.g. Brunswick Heads), particularly mobility
	impaired elderly residents
	Infrastructure missing/insufficient at bus stop locations (e.g. school bus route signage, Parket Oak as have transfer a reason and provide a reason an
	Pocket School bus turning area warning signage) • Poor rural road quality
	Importance of integrating bus services in internet platform as well as phone
	Supportive of busways and HOV (high occupancy vehicle) lanes
	Noosa has a free shuttle bus for central business area and Council funds additional
	services during peak periods
	 Issues with Byron Hospital roundabout and Ewingsdale Road congestion Byron bus interchange requires improved facilities
	 Byron bus interchange requires improved facilities Ballina Airport service demand; most passengers want to get to Byron, rather than Gold
	Coast.
	Have trialled 2 x EV buses in Ballina.
	Bus routes associated with large developments such as Harvest Estate.
	NR Buslines / Ballina Buslines
	104 buses in fleet between NR Buslines and Ballina Buslines
	Cash payment only
	Services require review Potter utilization of existing assets (buses idle during peak periods)
	 Better utilisation of existing assets (buses idle during peak periods) Need to find out what customers want
	 NR Buslines contracted for school services with public services as an add-on. Currently
	insufficient demand to increase PT services, would require funding.
	Little profit in airport services
	Poor rural road quality (e.g. Coolamon Scenic Dr very narrow)
	Prefer routes outside of busy congested areas due to delays (e.g. Byron cbd)

- Worker parking concerns in Byron Arts & Industrial Estate. Possible solutions could be a
 worker shuttle bus from a park'n'ride facility located outside of town (e.g. previous Cav
 Centre trial or near to rail trail)
- Locals use taxi to get between Ocean Shores and Byron Bay but complain about cost
- Interested in being involved in providing on-demand services
- On-demand services best option for small regional areas and could incorporate a range of vehicle types (e.g. shuttle bus, taxis, uber, etc). Open up to anyone who would like to participate.
- Recommend government provide online platform and start with a trial
- Already have apps and phone service set up
- Already involved in providing accessible transport services to schools and medical venues
- Pedestrian traffic congestion an issue in Byron, especially between Police Station and Jonson st roundabout

Byron Bay Kombis

- Would like to include EV scope in discussions
- EV limited to 180-200km route length
- High cost to convert 10 20 seat vehicles to EV. Interested in funding opportunities.
- Lack of charging infrastructure
- Keen to be involved in high use routes within Byron Bay (e.g. CBD to lighthouse) as he
 has experience with this type of service

Moving Byron Advisory Committee Members

Cr Swivel

- Importance of integrating bus services into internet (apps/website). Bus operators noted that recent bus upgrades will mean better integration with NSW Trip Planner from Jan 2024.
- Park'n'ride facilities adjacent to bus facilities
- Integration between different service types (e.g. buses to taxis)

Cr Westheimer

- Weekend, school and airport services a priority
- Use rail line for rail services
- Trial service on high use route, such as Byron CBD to Lighthouse and return

Cr Coorey


- Use Old Pacific Highway as busway? TfNSW advised that upgrades would be required to use as busway.
- Funding support available from TfNSW?

Cr Dev

- Need to have the services in place in order for passenger demand to increase
- Park'n'ride facilities adjacent to bus facilities (e.g. west end of Ewingsdale Rd, Cav Centre remove pine trees on west side to create more parking)

Basil Cameron

No.	Item	
	Separate local service, rather than single operator providing both local and regional	
	services	
	Use rail line for rail services	
	 Insufficient road space for active transport, bus infrastructure needed DCP should be amended to include road infrastructure requirements as per Council's 	
	RASP document and allow a funding reserve for public and active transport.	
	Use public transport to improve parking availability and road congestion	
	 Local services should stop in main streets, not on periphery as it's too far for mobility impaired people to walk. Use interchange for regional services, not local services 	
	Ian Pickles	
	 Bicycle/surfboard storage on front of buses. Bus operators supportive. Prams and wheelchairs will need to be inside bus. 	
	TfNSW	
	 Will investigate if Byron can be included in next round of <u>16 Cities Program</u> Investigating federal funding for a travel study to include Byron and inter-regional 	
	connections	
	 Investigate possible development of a Northern Rivers Regional Transport Plan (would include Tweed, Ballina, etc) 	
	School services double as public services	
	Ewingsdale Rd corridor duplication allows for multi-modal travel Description of the second	
	 Byron Bus interchange a good asset Consider all options for rail line, rather than just railway (e.g. use as a busway) 	
	 Consider all options for rail line, rather than just railway (e.g. use as a busway) Use smaller vehicles for on-demand services as they can navigate poor quality roads better than large buses 	
	VIC uses taxis for on-demand services	
	 E-scooter hire trial currently underway in Newcastle (located at trip end facilities). Any Council can apply for this trial. Vicky to send details. 	
	Will review if any incentives available to EV operators	
	Will follow up outcomes from "BusBot" EV trials in <u>Coffs Harbour</u> and Armidale	
5.	Actions	
	TfNSW:	
	 a) Can Byron be included in the next round of the 16 Cities Program? b) Confirm if TfNSW can undertake travel study which includes Byron and inter-regional connections 	
	c) Will TfNSW develop a Northern Rivers Regional Transport Plan (including Tweed, Ballina, etc)?	
	d) Provide details of e-scooter hire trial currently underway in Newcastle (located at trip end facilities)	
	e) Confirm if incentives are available to EV operators (e.g. to assist with cost of EV conversion)	
	f) Advise outcomes from <u>"BusBot" EV trials</u> in Coffs Harbour and Armidale	
	Council:	
	a) Distribute workshop summary to all invitees	
	Workshop closed at 4pm	





Moving Byron Public Transport workshop

Introductions

Cr. Mark Swivel

Judd Cornwall, Traffic Engineer, Byron Shire Council

Shelley Flower, Road Safety Officer, Byron Shire Council



Agenda

12:45pm Registration

1:00pm Introductions

1:15pm TfNSW presentation of public transport plans/strategies/projects, current trials, future directions and funding opportunities.

1:30pm Session 1 - Services connecting towns within Byron Shire

Roundtable discussion with all attendees to understand the following:

- Current and future services (for example, school, public, private, on-demand)
- Constraints and opportunities such as accessibility, safety, capacity/frequency, network changes, on-demand services, active transport, Net Zero emissions targets.
- 2:45pm Break and afternoon tea
- 3:00pm Session 2 Services connecting Byron Shire with other regions

Roundtable discussion with all attendees to understand the following:

- Current and future services (for example, public, private)
- Constraints and opportunities (for example, accessibility, safety, capacity/frequency, network changes, infrastructure, active transport, Net Zero emissions targets, state run bus network)
- 3:45pm Summary of outcomes and next steps
- 4:00pm Close



Transport for NSW

- public transport plans/strategies/projects
- current trials,
- future directions
- funding opportunities



Session 1 - Services connecting towns within Byron Shire

- Current and future services (e.g. school, public, private, on-demand)
- Constraints and opportunities such as:
 - accessibility,
 - safety,
 - capacity/frequency,
 - network changes,
 - on-demand services,
 - active transport,
 - Net Zero emissions targets.

2.45 to 3pm - Break and afternoon tea



Session 2 - Services connecting Byron Shire with other regions

- Current and future services (e.g. public, private)
- Constraints and opportunities such as:
 - accessibility,
 - safety,
 - capacity/frequency,
 - network changes,
 - infrastructure,
 - active transport,
 - Net Zero emissions targets,
 - state run bus network

3:45pm - Summary of outcomes and next steps



Thank you for coming along and participating!



Background Information

On-demand services and technology

On-demand services pick up and drop off from locations that the customer specifies for an agreed rate.

- On-demand public transport services have been trialed in several NSW regions, including the Northern Rivers in Alstonville/Wollongbar, Chilcotts
 Grass and Goonellabah TfNSW On Demand
- On-demand services have also been trialed on the Gold Coast Translink app

Net Zero emissions targets

TfNSW

have a program to transition all diesel and natural gas public transport buses to zero emission technology by 2050.

Active transport

- Active transport promotes the use of non-motorised forms of transport such as walking, cycling, scooters. <u>TfNSW Active Transport Strategy</u>
- For this workshop we want to consider incorporating active transport with non-active transport (i.e. multi-modal trips) through ideas such as:
 - o end of trip facilities (such as bike stands, toilets, water fountains, etc)
 - o stations with bike share
 - buses that can carry bikes



TRANSPORT

Byron Shire Council Public Transport Workshop

Chengjun Li – Director Transport Services Planning Vicky Sisson – Director Planning North





transport.nsw.gov.au





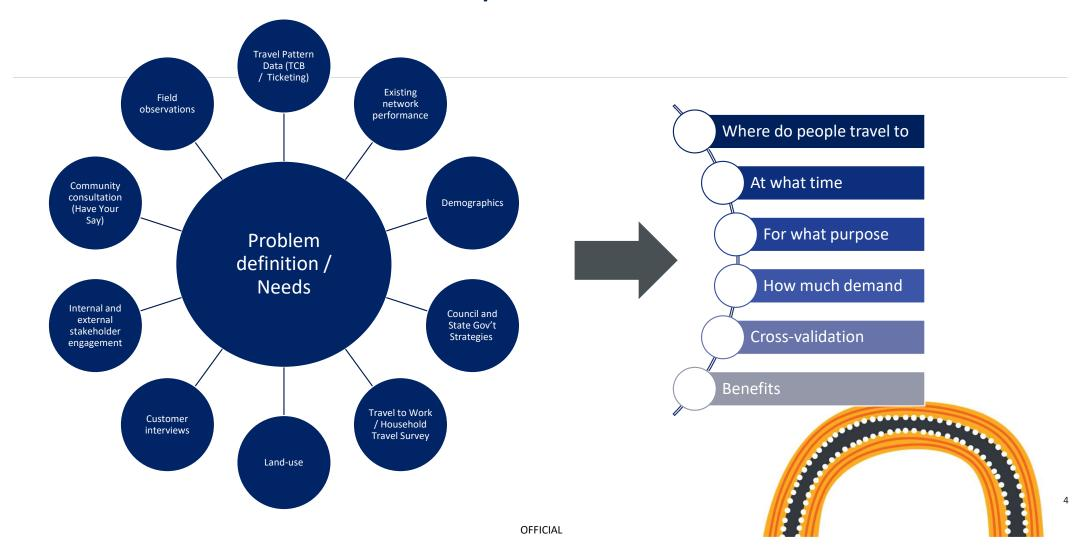
Transport pays respect to Elders past and present, and recognises and celebrates the diversity of Aboriginal peoples and their ongoing cultures and connections to the lands and waters of NSW.

01

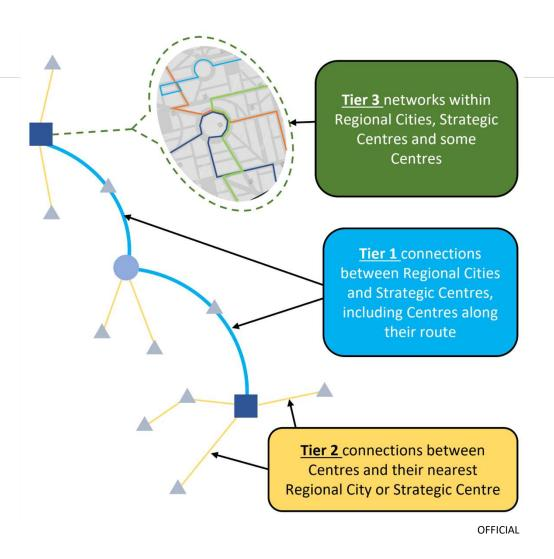
Public Transport Planning Principles



The information needed to plan services



Modes, Characteristics, & service levels

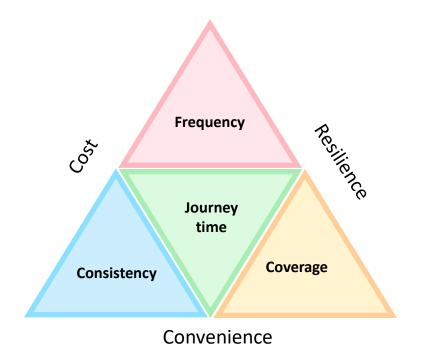


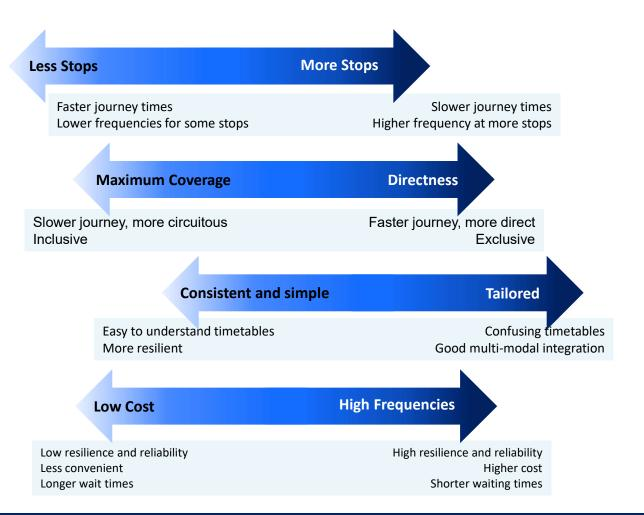
- The Service and Product Offering needs to be tailored to the customer and community context
- A typical approach is to 'Tier' the services to connect customers and place



Service Planning Trade Offs

The needs of each area are different and the process of meeting those needs will involve trade offs.

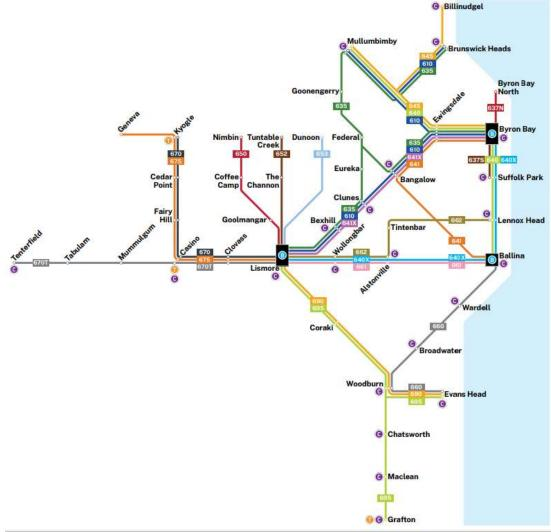




Current Network



B Northern Rivers regional bus network map



OFFICIAL

Integrated Transport Planning work

- Model of working in partnership with Councils, noting planning work can
 focus around a 'theme' with Byron having both a strong tourism and events
 pull, as well as a dispersed and diverse residential population.
- Transport has commenced work in partnership with Byron Council looking at ways to address movement of people in and around the area, including how we can increase opportunities for walking, cycling and public transport.
- We also need to understand needs relating to public transport accessibility, in order to develop potential plans for investing in various servicing frameworks applicable to the Byron community needs



OFFICIAL: Sensitive - NSW Government

Congestion

How do we address the Ewingsdale Road issue...

Problem – Capacity constraints along Ewingsdale Road resulting in significant congestion at interchange - at times resulting in 1km queues on highway. Exacerbated by lack of appropriate alternative travel choices?

Options – Includes duplicating corridor to provide greater capacity.

Need to think Multi-modal – Acknowledgement of need to provide greater travel choice.

- What would bus priority look like along here?
- How would we connect to other modes?



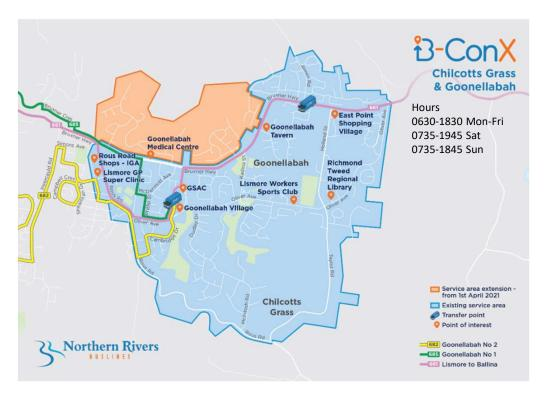
On-demand service examples

Some On-Demand models

1. Point-to-hub

Examples are Woopi Connect (Woolgoolga) and B-Conx (Goonellabah and Alstonville), Buses pick up anywhere in the service area to a hub, and is designed to connect with core route services to a major centre.

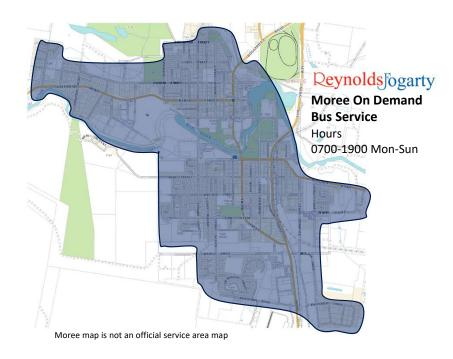
(Both examples also operate as point-to-point services)



Note that there are other on-demand models

2. Point-to-point

An example is Moree where the town route services were replaced completely by on-demand bus services. The service is self contained and picks up anywhere in the service area to any destination in the service area. There is no predefined hub because there are no core route services to connect to.



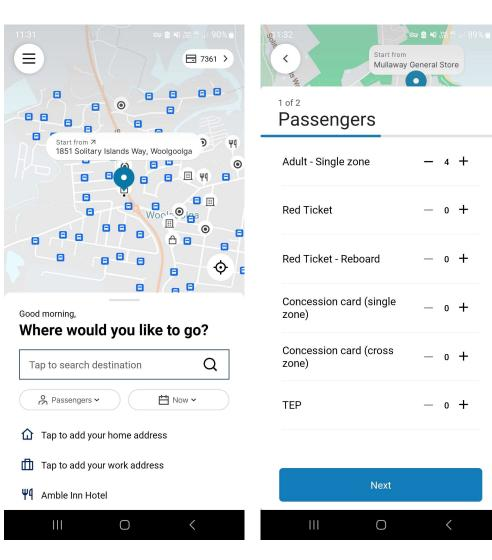
OFFICIAL

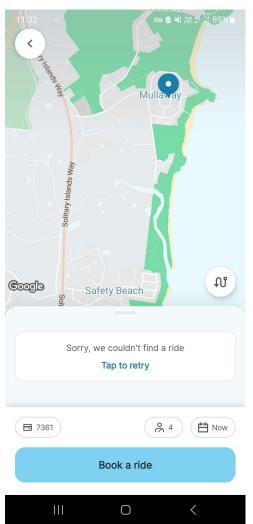
Expanded on-demand in the Northern Beaches





Road-testing On-Demand...








OFFICIAL

03

Active Transport

Beyond Public Transport – First and Last Mile

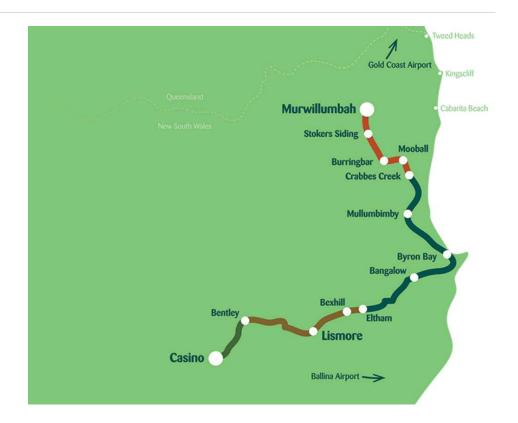


First-Mile Last-Mile

Rail Trail

Reuse of existing assets

- Northern Rivers Rail Trail:
- Connects Tweed –Byron Lismore Casino
- What might integrating services look like with an Active Transport spine?



Wollongong and Newcastle e-scooters

Trials around sustainable mobility devices.

- 12 months trial began on Friday 29 September in Wollongong & mid December in Newcastle.
- Enables riders 16 years and older to hop on an escooter on eligible roads and shared paths around these key regional cities.
- These provide options for integrating with public transport, widening the areas of accessibility to major public service stops.



03

Broader Regional Planning – Public Transport Focus

Flower, Shelley

From: lan Day <iday@nrbuslines.com.au>
Sent: Tuesday, 14 November 2023 1:16 PM

To: Flower, Shelley

Subject: FW: Moving Bryon Model for improvement of services

Attachments: 14112023121503-0001.pdf

Hi Shelly

Firstly thank you for inviting me yesterday.

Attached is an idea I shared with Transport for NSW for the Byron area that is very achievable.

In designing bus routes it is important to have a trunk route(Tier 1) to work off, Ballina to Pottsville can be covered over one hour so the perfect Trunk route. Other Tier 2 buses would have to meet the trunk route for interchange and Bangalow provides this perfect opportunity.

The following is an example of how it could work with a 10am Interchange point.

The four bus routes would be:

- 1. Ballina to Pottsville via Bangalow & Ocean Shores 2. Ballina to Byron then Bangalow via Bangalow Rd.
- 3. Byron to Mullumbimby / Brunswick Head / Ocean Shores 4. Lismore to Bangalow then Mullumbimby

The idea is to run the main trunk route in both directions every 1.5 hours from both directions E.g. Starting in:

Bus A. Ballina 9.35 to Bangalow for 10am then onto Pottsville via Ocean Shores arrive 10.40 Bus B. Pottsville 9.15 to Ocean Shores 9.35 to Bangalow 10am then onto Ballina for 10.25 Bus C. Leaves Ballina at 9am to Byron for 9.35 then leave 9.40 to Bangalow for 10am Bus D Leaves Byron at 8.35 to Mullumbimby for 9am then Brunswick for 09.15 Ocean Shores 09.30 (Meets with Trunk Route to Other areas) Bus E leaves Ocean Shores at 9.35 to Brunswick 9.50 then to Mullumbimby 10.05 Byron at 10.30 for start of next trip at 10.35 Bus F Leaves Lismore at 9.25 to Bangalow for 10am meet other buses then takes transfers to Mullumbimby for 10.25 Returns to Lismore at 10.35 from Mullumbimby back to Bangalow for 11am meet next trunk route.

This is only a summary of options but this idea will ensure.

Ballina is connected with Pottsville & Mullumbimby direct Byron is connected to Trunk Route at Bangalow to Lismore Byron is connected to Mullumbimby / Brunswick & Ocean Shores Ocean Shore can get to Brunswick. Trunk route to Bangalow thus Lismore & Ballina Mullumbimby is regularly connected to Bangalow thus Lismore / Ballina Mullumbimby is directly serviced to Byron and to Brunswick Ocean Shores thus connected to Trunk route to Pottsville.

More work is required but if you have any questions I am happy to explain to your team.

Hope this helps with your future planning?

lan

Ian Day | Depot Manager

76 Military Road, PO Box 1135, Lismore NSW 2480 T 02 6626 1499 | M 0428 283 808

Plan to Improve Services Pottsville to Ballina November 2023

