



Acknowledgement of Country

Byron Shire Council acknowledges and pays respect to the Bundjalung of Byron Bay-Arakwal People as traditional owners and custodians of the land within Byron Shire, and forms part of the wider Aboriginal Nation known as Bundjalung.

Council further acknowledges and respects the Widjabul and Mindjunbul people as Traditional Custodians within the Byron Shire.

Council recognises that the most enduring and relevant legacy traditional owners and custodians offer is their deep understanding of the land and water and their commitment to place.

Acknowledgements

Byron Shire Council would like to acknowledge the peer review panel who contributed to the development of this strategy; Rhonda James, Barbara Stewart, and one anonymous. (Please note that the responsibility for this document rests with Council and does not reflect the views of the peer review panel.)

Council would also like to thank the Integrated Pest Management Working Group for continued support and the editing and contributions of Tein McDonald.

Design: Virginia Bear, Little Gecko Media.

Citation

Byron Shire Council Integrated Pest Management Strategy 2019–2029. Byron Shire Council (2019). Mullumbimby, NSW.

Cover

Coastal Swamp Oak (*Casuarina glauca*) Forest of New South Wales and South-east Queensland, Endangered Ecological Community under the *EPBC Act 1999*. Left: uncontrolled Broad-leaf paspalum ground layer. Right: ground layer controlled by bush regeneration techniques. Source: K. Love, 2018.

Our commitment to Integrated Pest Management — a message from our Mayor

In 2013 Council passed an innovative resolution aspiring to stop the use of pesticides in highly frequented public places in order to reduce risk to people, particularly children, and the environment. I am proud that Byron Shire is one of the leading Councils in Australia when it comes to Integrated Pest Management (IPM), in particular reducing the use of chemicals across Council owned and managed land. This IPM Strategy is the result of five years work aimed at minimising pesticide use in our Shire, whilst maximising best practice weed management for our biodiversity rich areas.

As a Council we have been making steady progress to move towards a more chemical-free Byron, investing in steam weeding technology to eliminate the use of herbicides in our towns, villages, parks and high-traffic areas. It's been incredibly successful and well-received by residents and visitors alike. Another example of our innovate approach is using where possible, biological controls on aquatic weeds, which have been highly effective for us.

The 2018 Integrated Pest Management Policy and IPM Strategy 2019–2029 set out our approach to pesticide use and wherever possible, we will avoid it. But we also recognise that Council has a legal requirement to act quickly and responsibly in addressing biosecurity risks under NSW Biosecurity legislation. At times this will require a pesticide to be used to protect Byron Shire, and other parts of our region, from pests identified by the NSW and Australian Governments as having the potential to cause immense damage to our biodiversity, health and infrastructure. Nonetheless, the use of any pesticide will be subject to strict protocols for decision-making described in this Strategy, and in keeping with Council's Pesticide Notification Plan.

As we move towards a future of changing climate and new challenges to our environment, Byron Shire Council is committed to on-going research, trials of new technologies and innovative methods as they become available. Our management of pests will continue to evolve to encompass all the tools at our disposal such as bio-controls, turf management and restoration techniques that facilitate resilience. The integration of these technologies will take us into ground-breaking territory, un-tried by any other Council in Australia. It will require education (as it is knowledge-intensive) and time, in order to trial and experiment.

Implementing these actions will lead us into a bold new future where pesticides may become obsolete. I look forward to that day.

Simon Richardson



Executive summary

In Australia, pest species and their prevalence cost billions of dollars per year, significantly threatening human health, biodiversity, agriculture and infrastructure. Under changing climatic conditions, pest ranges and their control methods will also change. This means our responses require a new innovative approach encompassing all the tools at our disposal.

In Byron Shire, our biodiversity values are unique and impacts from pests are at a higher risk of diminishing those values. To meet these threats, our underlying principle is to facilitate and increase resilience through timely interventions and ecological restoration techniques.

In 2013, Council resolved to develop a Shire-wide Integrated Pest Management Policy and Strategy with an aspiration to

reach the goal of "ceasing the use of all chemical based herbicides and repetitive use of all chemical pesticides in highly frequented, public use areas within 5 years".

This resulted in a substantial reduction in the use of pesticide across children's playgrounds, bus shelters, town centres, garden beds, rural roadsides and sports fields. This achievement is significant as it re-defined best practice, considering all known control methods, promoting those with the least potential to cause harm, while delivering the required outcomes.

Council's Integrated Pest Management (IPM) Strategy 2019–2029, underpinned by Council's adopted IPM Policy 2018, further delivers on this aspiration by providing specific tools and procedures enabling its execution, while attaining effective pest control on all Council owned and managed land. Our IPM suite of tools, comprises innovations such as specialised turf management, steam weeding, bio-controls and low toxicity selective herbicides. Already integrated into Council practices, their use continues to rise alongside procedures for continuous improvement and clearly defined protocols for when pesticides can be used.

Biosecurity is now a legislated duty for land managers across all land tenures, and is conveyed throughout all levels of government. IPM integration is knowledge based with new innovations in methodology, particularly bio-controls, offering exciting opportunities to reduce our pesticide reliance. Continuing advancements, coupled with sound ecological principles will take our aspiration into new territory, supporting resilience, effective pest control and our Biodiversity values.

is an effective and environmentally sensitive approach to pest management that relies on a combination of commonsense practices. IPM programs use current, comprehensive information on the life cycles of pests and their interaction with the environment.

This information, in combination with available pest control methods, is used to manage pest damage by the most economical means, and with the least possible hazard to people, property, and the environment.

(EPA, 2019).

Divided into three parts, the IPM Strategy:

- 1 Provides information on the new legislative requirements, planning context and current practice. It investigates and presents the current science regarding invasive species, herbicide resistance, climate and elevated CO₂.
- 2 Describes the development of the IPM Strategy, Councils integrated improvements in practice, IPM Framework and methodology alongside available control methods to date.
- 3 Delivers tools supporting IPM including Council's pesticide exclusion and minimisation zone mapping, Pesticide Use Decision Tree, Pesticide Notification Plan and Invasive Plant Species List.

Management actions further outline how and when Council will deliver each goal alongside the reporting mechanisms that support continuous improvement.

Table of contents

| Our commitment to Integrated Pest Management | 3 |
|--|----|
| Executive summary | 4 |
| PART 1 CONTEXT | 6 |
| Introduction | 6 |
| Strategy structure | 7 |
| Purpose and scope | 7 |
| Byron Shire demographics | 8 |
| Biodiversity and infrastructure protection — current practices | 9 |
| Byron's environmental future | 10 |
| Invasive species in Byron Shire | 12 |
| PART 2 FRAMEWORK | 14 |
| Planning context | 14 |
| Development of the IPM Strategy | 14 |
| Case study: Small Steps to Healthier Roadsides | 18 |
| IPM methodology | 20 |
| Methods of control | 23 |
| PART 3 TOOLS | 28 |
| 1 Pesticide exclusion and minimisation zones | 28 |
| 2 Pesticide use decision tree | 30 |
| 3 Pesticide use notification plan | 30 |
| 4 Rous County Council | 30 |
| 5 Actions | 32 |
| References | 34 |
| Appendix 1: Byron Shire Council Invasive Plant Species List | 36 |

Types of pesticides:

- Insecticides—insects
- Herbicides—plants
- Rodenticides—rats and mice
- Fungicides—fungi
- Larvicides—larvae

Within the IPM Policy a pesticide is defined as:

An agricultural chemical substance as defined by the Agricultural and Veterinary Chemicals Code Act 1994. This definition covers bactericides, baits, fungicides, herbicides, insecticides, lures, rodenticides and repellents.

Pesticides are used in commercial, domestic, urban and rural environments (*Pesticides Act 1999*). A pesticide may be natural or synthetically produced.

For the purposes of this Policy, a pesticide continues to be regarded as a pesticide even when it is mixed with some other substance (whether or not the other substance is a pesticide). Products that are pesticidal in their action but are entirely based on biological agents not harmful to humans are not considered a pesticide for the purposes of this policy.



A pest is defined as a species, strain or biotype of a plant or animal, or a disease agent that has the potential to cause, either directly or indirectly, harm to (a) human, animal or plant health or (b) the environment (*Biosecurity Act 2015*).



Introduction

Pest species and their impacts are widely acknowledged as a significant threat to human health, biodiversity, agriculture and infrastructure. In Australia, it is estimated that the annual cost to the economy from the impact of weeds is close to \$5 billion (McLeod, 2018) and from pest animals more than \$1 billion (NRC, 2016). The effective on-going management of pest species requires a strong commitment across all tiers of government and community. It includes all who manage land, aquatic environments, or known pathways for species movements.

In 2012, the Intergovernmental Agreement on Biosecurity developed a set of principles informing the *Australian Weeds Strategy* (2017–2027). These principles also underpin the NSW *Biosecurity Act 2015* and Biosecurity Regulation 2017. Repealing 14 pieces of legislation and enacted in July 2017, the Act is implemented at a regional level by the *Local Land Services North Coast Regional Strategic Weed Management Plan* (2017–2022) and *North Coast Regional Strategic Pest Animal Management Plan* (2018–2023).

The Intergovernmental principles are further reflected within the NSW Invasive Species Plan (2018–2021) and the NSW Biosecurity Strategy (2013–2021) which outline the responsibilities and key deliverables for invasive species management state-wide. Local Control Authorities (Rous County Council) are responsible for priority weed control programs including enforcement, inspections and training. While Byron Shire Council (Council) has an obligation under the Local Land Services Act 2013 and Companion Animals Act 1993 to provide pest control programs across land they own, occupy or manage.

Given the new legislative requirements it is timely that in 2018, Council adopted its Integrated Pest Management Policy (Policy) outlining the goals and objectives for effective and efficient control of pests on Council owned and managed land. Building on the original resolution (13–621) from November 2013, and five years of implementation, this Integrated Pest Management Strategy (Strategy) is based on the principle of continuous improvement while delivering the objectives of effective pest management under the new biosecurity, and recent biodiversity conservation legislation.

Mission: To continuously improve upon and integrate new pest management technologies on Council owned and managed land that increase and facilitate resilience while maintaining human health, biosecurity, infrastructure and our unique biodiversity values across the Shire.

Purpose and scope

This Strategy outlines priority actions, and provides tools to deliver the objectives of the Integrated Pest Management Policy.

It applies to all Council owned or managed land including Community land, Operational Land and Crown Land where Council acts as Trust Manager.

Once adopted, the Strategy will commence and be deliverable through the outlined actions on a continuous improvement basis for ten years, with a review at five years.

Outside of the scope of the IPM Strategy:

- private land, Commonwealth and all other lands, including Crown Land where Council is not acting as the Trust Manager
- marine pests
- native (nuisance) plants and animals
- domestic or public health pests (such as midges, mosquitoes, rodents, cockroaches)
- pathogens of humans, domestic animals or livestock.

Strategy structure

Purpose, scope and mission
Demographic and current practice
Environmental future

Framework
Planning framework
Development and lessons
Methods of control

Tools

Methods and mapping
Pesticide use
Actions and deliverables

2013

Council Resolution 13-621

"cease the use of all chemical based herbicides and repetitive use of all chemical pesticides in highly frequented, public use areas. within 5 years." **2018**



Integrated Pest Management Policy

Outlines the goals and objectives for effective and efficient control of pests on Council owned and managed land.

2019

Integrated Pest Management Strategy



Outlines priority actions, and provides tools to deliver the objectives of the Integrated Pest Management Policy.

Facilitates the adoption of IPM practices that reduce risk while attaining desired outcomes and legislative requirements.

Provides information to the community on various pest management controls.

Provides protocols for pesticide use under legislative and other obligations.

Identifies pesticide exclusion and minimisation zones.

business properties 1454 High Environmental Value vegetation 243km² 43%

Threatened ecological communities 82 km² (15% of the Shire)

National Parks and Reserves 93 km² (17% of the Shire)

Council restoration sites 5.55 km²

population 33 987

farms 546

residential properties 13 585

2 to 3 persons per dwelling

total land area 567 km²

coast 39 km rivers 438 km roads 600 km footpaths & cycleways 83 km

Byron Shire demographics

In Byron Shire, population growth over the last decade has increased by almost 4000 residents. However, it is estimated that our Shire hosts an additional 11 100 overnight visitors each day (i.d Consulting, 2018).

The delivery of core services to this temporary population was estimated to be \$23 million last financial year (2017–18) with Airbnb generating approximately \$62.7 million in revenue over the same period (i.d Consulting, 2018).

As these figures are predicted to rise, the pressure on land, infrastructure and our natural environment is immense, with increasing numbers of overnight visitors providing potential pathways for invasive species from all over the world.

2.04 million visitors per year

Overnight: 1.01 million (2017-2018)
Day trippers: 1.02 million (2017-2018)
14 000 visitors each day

each figure represents 10,000 peopl

Biodiversity and infrastructure protection — current practices

Invasive pests are ranked as the number one threat to species listed under the Commonwealth *Environmental Protection and Biodiversity Conservation Act 1999*, affecting the largest number (82%) of Australian threatened taxa (Kearney et al. 2018) and are the main cause of extinction for 22 of the 27 recorded extinct mammals (Low, 2017). Yet biosecurity for the environment has only very recently gained equal standing alongside plant and animal biosecurity (Craik et al. 2017), previously only driven by agriculture and trade.

Comprising 15% of the Shire, Threatened Ecological Communities (TECs) are defined and protected under federal and state legislation. These communities (nine listed at state level as Endangered and two listed federally as Critically Endangered) are at the highest risk of degradation resulting from clearing, altered land use and introduced pest invasions.

Council's bush regeneration team currently manage restoration sites of which 50% are TECs. They largely comprise Crown Land sites covering 3.35 km² and 2.2 km² of Community and Operational Land.

In addition, our local community volunteers currently include 38 groups contributing works across a range of ecological communities, many of which are TECs. There are 26 locality groups (currently under the auspice of Brunswick Valley Landcare), ten separate incorporated groups and the Byron Shire Chemical Free Landcare Group. Operating on mainly Crown Land sites (e.g. Main Beach dunes), 170 volunteers contribute over 5700 (\$228 000) volunteer hours per annum across 18 km² of the Shire.



Urban, rural and infrastructure pest management

Byron's urban and rural landscape provides infrastructure and services to 15 500 rateable properties and up to 14 000 visitors per day.

Infrastructure maintained by Council incorporates 600 km of roads, 83 km of pathways and cycleways, four sewage treatment plants, numerous playgrounds, parks, public garden beds, bus shelters, four village centres and 23 sports fields.

Following the 2013 Council resolution (13-621), pest control methodologies changed to achieve a major reduction in the use of pesticides use through the application of alternative control methods.



2014

Main Beach dune restoration.

Source: B. Smeuninx.

A community volunteer project.

Tyagarah Byron's environmental future Large scale removal of vegetation has been cited as a key threat to Biodiversity (Byron Shire Council, 2019) alongside human activities and a changing climate. With humans as the most invasive species of all and responsible for all pest introductions (Fleming et al. 2017), the on-going disturbance created by development provides ideal conditions for invasive pests, and increases their ability to prevail. As fragmentation of our areas of high environmental value escalates, natural resilience to disturbance declines and with it, Byron Shire's threatened species and threatened ecological communities (Byron Shire Council, 2019). Ewingsdale Ecological resilience is generally defined as the ability of ecosystems to resist permanent structural change and maintain ecosystem functions. The ability of ecosystems and their component species to survive (and have the potential to respond) to such changes will depend on a range of factors, including genetic fitness (Jackson et al. 2016). Source: Google Maps, 2019

The principle underlying Council's Integrated Pest Management Strategy is to

increase the ecological resilience of Byron's natural environment by managing pests through a suite of tools and timely interventions.

It is knowledge intensive, requiring a landscape context and systems-based approach. Current best practice will be examined, implemented and monitored on a continuous improvement basis. These actions will require effort and openness to trialling new techniques and further, will challenge what is already accepted and known.

The integration of pest management practices means that each site will need individual evaluation for the best outcome, inclusive of human health, the environment and infrastructure protection.

Climate, elevated CO₂ and invasive species

Human induced activities responsible for altering concentrations of greenhouse gases are now widely accepted as slowing heat loss and altering the basic weather patterns encompassing the earth's climate.

Fluctuations in weather such as increased drought, alterations in temperature, fire and storm frequency and intensity are attributed to a change in climate and specifically, the rise of carbon dioxide (CO_2) concentrations. Current data from CSIRO (2018) indicate that concentrations of CO_2 are higher now than at any time in the past 800 000–20 million years.

Under elevated CO₂, the range of species (native and introduced) will change alongside the control mechanisms surrounding them (Waryszark et al. 2018, Fleming et al. 2017, Fernando et al. 2016, Varanasi et al. 2016, Scott et al. 2014 & Duursma et al. 2013). In terms of pest management, reliance on one type of control under all scenarios is no longer feasible or efficient. Therefore, pest management within Byron Shire must evolve to incorporate the entire tool set available and be relevant from a catchment level down. Each member of the community will be involved in a Shire wide response as the vectors for spread will further increase under climatic change events such as increased flooding or storms.

The NSW government states that climate change is the greatest long-term threat to biodiversity (DECCW, 2010). As a key threatening process under both the NSW *Biodiversity Conservation Act 2016* and the *Environment Protection and Biodiversity Conservation Act 1999*, pest species will further contribute to a change in "the structure, composition and function of ecosystems". It is therefore crucial that pest management actions be designed to increase resilience through restoration principles (OEH, 2018 & SERA, 2017) and be applied to all Council owned and managed land regardless of function.



Guidance from the Invasive Species Council

The Invasive Species Council is a not-for-profit charitable organisation dedicated to keeping Australian biodiversity safe from weeds, feral animals and other invaders.

In the recent report *Protect Australia from Deadly Invasive Species* (2018), the Invasive Species Council states:

"We cannot save species and ecological communities without abating the major causes of decline".

The report identifies a need for stronger environmental biosecurity measures at a national level, and outlines six priorities. Priorities 3, 4 and 5 are considered within this strategy.

- **1 Strengthen biosecurity institutions and capabilities** Boost standards of environmental biosecurity by reforming the institutions delivering biosecurity services and allocating a fair portion of new funding to the endeavour.
- **2 Solve problems through research & innovation (\$55M/5 years)** Commission research to solve Australia's most important environmental biosecurity problems.
- **3 Border door-knockers: prevent new species invading Australia (\$50M/5 years)** Comprehensively identify biosecurity risks to the natural environment and take strong measures to stop harmful new species arriving and establishing in Australia.
- **4 In-country risks: nip invasive species in the bud (\$40M/5 years)** Identify emerging or potential invasive species threats to the natural environment and take action to prevent them becoming serious threats.
- **5 Established invaders: abate Australia's worst invasive threats (\$80M/5 years)** Systematically assess, list and abate the major threats to Australian species and ecological communities.
- **6 Protect islands from invaders (\$5M/5 years)** Protect Australia's islands from invasive species by strengthening biosecurity and prioritising efforts to control and eradicate established invasive species.

Invasive species in Byron Shire

Invasive Plant Species List

In NSW, the newly enacted *Biodiversity Conservation Act 2016* requires assessments that include probable biodiversity outcomes based on the presence of 'High Threat' invasive species.

Dorrough et al. (2018) devised a system to assess 263 invasive plant species and generated a list of 201 plants that are "likely to reduce ecological restoration outcomes". This list formed the basis (cross-referenced with the regional weed species list in the Local Land Services plan (2017–2022) of the Strategy's Invasive Species List (Appendix 1 and on Council's website) while illustrating the *Biosecurity Act 2015* legislative actions.

In addition, species were investigated for current control methodology alongside flowering/fruiting seasons for those specific to Byron Shire. The actions prescribed for certain invasive plant species within the List are therefore based on all recent data available and underpinned by the requirements of the current legislation. [Note: the Invasive Species List is not exhaustive and will be updated as new technologies or species emerge.]

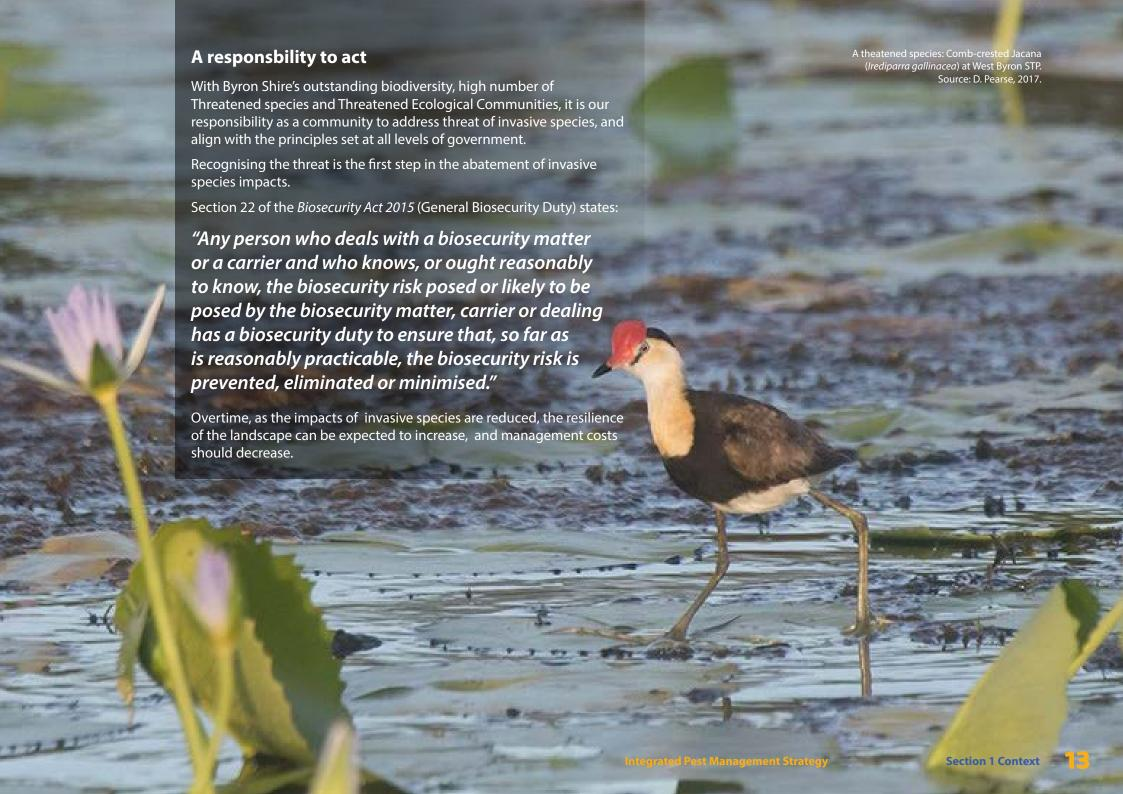
Byron Shire Pest Animal Management Plan

Under the *Biosecurity Act 2015*, pest animals are not defined by species. However, the Local Land Services Plan (2018–2023) lists localised pest animal programs that inform Council's Pest Animal Management Plan 2018–2023 (the Plan).

In Byron Shire, established pest animals include Wild dogs, European red fox, Feral cat, Indian myna, Cane toad and European rabbit.

The plan directs that the impacts of these species should be reduced.

Current control methods and future actions are for trapping and shooting pest animals, and do not include the use of pesticides.





Planning context

The implementation of the NSW *Biosecurity Act 2015* is through through Local Land Services Plan's for Weed Management (2017–2022) and Animal Management (2018–2023). These two plans provide detail on the required actions at a regional level and deliver:

- information on Biosecurity Management Tools under the Act
- regional information on specific alert species
- guiding principles for pest management and prioritisation
- pest management categories and goals for individual pest species
- regional actions, Implementation and Key Performance Indicators (KPIs).

As Byron Shire's regulator for weed species listed under the Act, Rous County Council's local priority weed lists (available on their website) outline their invasive species deliverables, driven by the State. Invasive species legislated as Prohibited Matter, Regional Recommended Measures, Biosecurity Zones and Control Orders will be administered by Rous with all others falling into control jurisdiction by land Tenure.

Development of the IPM Strategy

In November 2013, Council passed Resolution 13–621(the Resolution) to develop a Shire wide IPM Policy and Strategy which established an internal Integrated Pest Management working group and a Draft Byron Shire Integrated Weed Management Strategy. The core aspiration of the Resolution was to

"reach the goal of ceasing the use of all non organic chemical based herbicides and the repetitive use of all non organic chemical pesticides in highly frequented, public use areas within five years".

In 2018, the Byron Shire IPM Directions Document provided a timely review of Council's progress in the five years following the Resolution with case studies evaluating the successes and impediments encountered. It also defined the terminology used within the Resolution and considered the areas where complete cessation was restricted by either:

- 1. unacceptable risk to Human Health and Safety or
- 2. prohibitive cost to maintain the site without decreasing its functional, environmental or aesthetic value.

National Biosecurity Committee

- Intergovernmental Agreement on Biosecurity
- National Biosecurity Response Agreement

NSW Minister for Primary industries

- Biosecurity Act 2015
- NSW Biosecurity Strategy
- NSW Invasive Species Plan

State and Regional weed and animal Committees

- Local Land Services Regional Strategic Weed Management Plans
- Local Land Services Regional Strategic Pest Animal Management Plan

Local Government Area

- Byron Shire Council IPM Policy and Strategy
- Byron Shire Council Pest Animal Management Plan

RISK = HAZARD X EXPOSURE

"A hazard is anything that can cause harm, whereas risk is the potential for a hazard to cause harm".

(Toxicology Education Foundation)

Managing risk is a major driver across all industries alongside the delivery of benefits.

Where a risk is lowered through active responsible management, then the derived benefit may be considered to be worthwhile. Conversely, if the risk is unable to be managed or reduced, then that risk must outweigh the benefit and all associated actions must reflect the risk.

Did you know

Premised on 'shared responsibility', each owner or manager of land now has a legislative duty to control invasive species.

The result of the Directions Document was a refined pathway towards an Integrated Pest Management Policy that considered and consulted across community while aligning with the new legislative requirements. Underpinned by the continuous improvement principle, the Policy was adopted by Council in August 2018 (Resolution 18-565) with three clear objectives for implementation within this Strategy.

IPM Policy Objectives

Objective 1 Provide guidance for the development of an Integrated Pest Management Strategy (IPM Strategy) that will optimise efficient and effective resolution of pest problems while avoiding adverse impacts upon human health and the environment.

Objective 2 Establish decision-making tools to underpin and inform Integrated Pest Management. These tools include (but are not limited to):
(i) a digital map — pesticide exclusion/minimisation zones
(ii) a set of protocols — Managers Pesticide Use Decision Tree.

Objective 3 Provide impetus for Council to build, improve and maintain employee and contractor knowledge and skills for selecting the lowest risk methodologies, including but not exclusively applying non-pesticide methods, for attaining the desired pest management outcome on Council-managed land.



Innovations to date

As illustrated earlier, the on-going use of the steam weeder/cleaner maintains all children's playgrounds and CBD areas.

In addition, the following new strategies have been implemented:

- the introduction of plant species selection that outcompete invasive species and require little maintenance
- the installation of garden bed edging and an improved mulching regime that reduce the ability of invasive species to survive
- staff training in timing of control mechanisms to enable budgetary constraints.

Aspirations for future management include the gradual introduction of soft fall rubber in playgrounds which require minimal maintenance and limit pest species growth.

On sports fields, there have been improved practices in turf management such as soil aeration, fertilisation and irrigation.

These practices have resulted in all Byron's sports fields being pesticide free except our Premier Grade A playing fields.

While our high quality playing surfaces still require occasional pest control, only the lowest hazard selective pesticides available are used. If and when required, the formulations are species-specific with little or no impact on the desirable turf.

Did you know

The use of glyphosate has been eliminated on all of Byron's sports fields and is only rarely used around infrastructure such as fence posts.

Small Steps to Healthier Roadsides

The Goonengerry Landcare model promotes the gradual replacement of invasive weeds with suitable native species on rural roadsides, reducing both financial and environmental impacts over time. Adjacent landowners have volunteered to improve their roadside vegetation utilising the National Standards for Ecological Restoration (2017) techniques.

Cavanbah Grade A Sports field. Source: A. Erskine, 2018.

Roadside maintenance

After the Resolution in 2013, pesticide use for the maintenance of roadside vegetation was considerably reduced through the replacement of broad scale herbicide control with a program of selective slashing (along rural roadsides) and brush cutting (around fences and guard rail). This change in methodology has had varying outcomes resulting in increased:

- pot holes due to encroaching weed vegetation (which undermines the road surface)
- diversity of invasive species along roadsides and in culverts
- invasive species dispersal due to mechanical removal and spread
- cost of maintaining the roadside maintenance program.

While the benefit of this change in methodology has reduced pesticide use and the risk of exposure to herbicide, safety and infrastructure maintenance costs and risks have increased. In addition, the enactment of the *Biosecurity Act 2015* and Biosecurity Regulation 2017 now requires a need for additional management actions to meet the new legislative requirements. Weed management on roads and road reserves within Council responsibility falls under

both

NSW Biosecurity Act 2015, Schedule 1 Part 3, Duty to control weeds on roads

- 1 A biosecurity duty imposed on an occupier of land under Part 3 to prevent, eliminate or minimise any biosecurity risk posed or likely to be posed by weeds on that land extends to weeds on:
 - **a** Any part of a road that intersects the land, not being part of the road that is fenced on both sides, and
 - **b** The half of the width of any part of a road that forms part of the boundary of the land, not being a part of the road that is fenced on both sides, and
 - **c** Any part of a road that forms part of the boundary of the land, being part of the road that is not fenced on the side forming part of the boundary but is fenced on the other side.

and


Roads Act 1993 Part 9, Division 3: Section 142

- 1 A person who has the right to the control, use or benefit of a structure or work in, on or over a public road:
 - a must maintain the structure or work in a satisfactory state of repair, and
 - **b** in the case of a structure (such as grating or inspection cover) located on the surface of the road, must ensure that the structure is kept flush with the surrounding road surface are so maintained as to facilitate the smooth passage of traffic along the road,

and the person is, by this section, empowered to do so accordingly.

Future aspirations for roadside maintenance include specialised staff training to recognise and encourage desirable low stature species that out compete undesirable high stature species over the long-term.

This type of methodology will gradually reduce the maintenance required, allowing for timely interventions elsewhere while meeting legislative and financial obligations.





In 2017, Goonengerry Landcare Group approached Council to initiate a partnership in order to rehabilitate a section of their neighbouring roadside, which had undergone significant roadworks including:

- 1 modification of the headwater of Byrangerry Creek (photos top of page 19)
- 2 a steep bank cutting to enable the road up-grade and associated drainage (photo above left).

However, germination of the grass seed failed, leading to soil erosion, weed infestation and clogging of the table drain. This resulted in an increase in exotic species, siltation across the road and slip and subsidence on adjacent properties and road pavements.

Working in conjunction with Council, Essential Energy and the Environmental Trust, Goonengerry Landcare initiated and completed a planting in 2017 along the roadside and at the headwater of Byrangerry Creek (photo above right). Utilising restoration techniques, they have maintained the roadside planting, successfully reducing maintenance and the use of herbicide over time.





Planting

In some instances, plantings are used to control and or supress exotic species invasion in areas that have:

- a high level of disturbance such as road works, cut and fill or vegetation denuding
- safety implications due to their location such as roundabouts or nature strips
- circumstances require an infill planting in order to replace vegetation that has been taken away such as camphor clearing along riparian zones or
- infrastructure that incorporates water sensitive urban design such as stormwater drainage or erosion control.

The methodology for planting in such circumstances can be found on Council's website within the guidelines for preparing a Vegetation Management Plan. Good practice planting procedures include:

- 1. species selection of local indigenous native species that reflect the plant community closest to or expected to have formed originally at the site
- 2. ensuring that all plant stock is derived from local provenance seedling stock wherever possible
- 3. the appropriate preparation of planting areas, particularly the control of exotic species at, and close to the site
- 4. occurrence of planting only when there is sufficient soil moisture, or where resources allow for additional watering
- 5. allocation of sufficient resources to control weeds until a sufficient canopy has established.

Further information on species selection is available as part of the National Standards for Ecological Restoration and species specific information, such as availability of planting stock can be found in the Native Species Planting Guide.

IPM Methodology

"Integrated Pest Management (IPM) is an effective and environmentally sensitive approach to pest management that relies on a combination of commonsense practices. IPM programs use current, comprehensive information on the life cycles of pests and their interaction with the environment. This information, in combination with available pest control methods, is used to manage pest damage by the most economical means, and with the least possible hazard to people, property, and the environment". (EPA, 2019).

Management decisions regarding control methods for a particular pest require a four-tiered approach.

introduced

Set action thresholds

These are points at which pest control management must be undertaken, or its objectives changed. They will vary depending upon the pest species and its location.

Based on the generalised invasion curve (below), action thresholds are listed in the Local Land Services Plan (2017-2022) by species, regardless of land tenure. These thresholds may differ depending

on whether the pest has a directive under legislation or if it is a risk to public health and safety or infrastructure. Once the appropriate action is decided, control of the pest should be timely, efficient and monitored.

As Rous County Council regulates the Byron Shire local government area, certain weed species are notifiable to them for control (Rous, 2019). For example, where a species is listed for prevention or eradication, notification and enforcement applies by Rous.



| Category | PREVENTION Weed species absent. | ERADICATION Small number of localised populations — eradication possible. | CONTAINMENT Rapid increase in distribution and abundance — eradication unlikely. | LONG-TERM MANAGEMENT / ASSET PROTECTION Weed widespread and abundant throughout its potential range. long-term management aimed at asset protection. | |
|---------------------|--|--|--|--|---|
| Objective | To prevent the weed species arriving and establishing in the Region. | To permanently remove the species and its propagules from the region OR destroy infestations to reduce the extent of the weed in the region with the aim of local eradication. | To prevent the ongoing spread of the species is all or part of the Region. | To prevent the spread of weeds to key sites/assets of high economic, environmental and social value, or to reduce their impact on these site if spread has already occurred. | |
| Biosecurity Duty | Prohibited Matter. | Biosecurity Control Order. Biosecurity Zone. Regional Recommended Measure. | Regional Recommended Measure in core infestation. | Mandatory Measure. General Biosecurity Duty. | - |

Based on Four stages of weed management generalised invasion curve. Invasive Species Council 2018, and Action threshold table for Biosecurity Act 2015. Local Land Services 2017.

AFFECTED AREA/ — MANAGEMENT STS

TIME

20

Three plant species listed for containment include Giant devils fig, Green cestrum and Yellow bells (see Appendix 1) which are widespread on rural roads within the Shire. These pest plants are targeted by Rous County Council on a regular basis with notifications appearing on their website of the location, species and control methods used.

2 Prevention

The first line of defence for IPM is prevention of the pest. Early detection and intervention is the most cost and resource effective control method available and implemented by:

- correct identification of the pest threat then immediate establishment of protocols to limit its spread and the conditions it requires to survive such as; ensuring wash down procedures, complete removal of the species from equipment or sensitive areas
- immediate action by the control authority (where necessary) or the land manager to eradicate or control the threat (e.g. Fire ants, Prohibited Matter or Control Order plants)
- education and training to recognise the threat and the varying control mechanisms available for its control.

3 Identify and monitor

Correct identification and control methods are vital within IPM

Tools are available online at Department of Primary Industries along with the Weedwise app. Providing information for over 300 weed species in NSW including:

- legislative requirements
- pictures and descriptions
- impacts
- the control methods available
- current information on pest animals and insects.

Council's Invasive Plant Species List (Appendix 1 and on the website) provides further information on certain invasive plants flowering and seeding regimes, associated legislation and the current control methods available. Monitoring the occurrence of pest species is vital to ensure containment and appraisal of action thresholds of biosecurity risks.

Council bush regeneration sites bought to maintenance level after one year

| Primary | 123 | person days worked | |
|-------------|------|--------------------------|---|
| Filliary | 59.7 | litres of herbicide used | |
| Maintenance | 29 | person days worked | Sites: 14 |
| Mannediance | 9.7 | litres of herbicide used | Total Area: 21.8 hectares Source: D, Filipczyk, 2018 |

4 Evaluate and control

Once the pest requires action, and control is necessary, site specific evaluation takes place and wherever possible. The most effective known control method with the least risk to human health and the environment is employed.

The appropriate method is determined by utilising the IPM tool box and if necessary, Council's Pesticide Use Decision Tree (page 29). Management actions are then continuously monitored, updated or changed as further information becomes available. Pesticide usage and reporting mechanisms are then employed for outcome assessments and will include adaptive management options based on results.

Council's bush regeneration team continuously monitor both time and herbicide use (required under the Pesticide Regulation 2017) across their sites, aiming to reduce them to a maintenance level program. In this way, the decrease of herbicide use is measurable (graph above) and on-going. For example, over the last financial year, 14 of their 44 sites had a reduction in herbicide usage of 84%, where it will be maintained and further diminished over time.

General Biosecurity Duty

The management of pest species is recognised federally and, in NSW, the *Biosecurity Act 2015* is administered by the NSW Department of Primary Industries, with regional plans delivered by Local Land Services.

The common message across all levels of government is that pest management is a shared responsibility regardless of land tenure and is premised on risk. In keeping with shared community responsibility is the legally enforceable General Biosecurity Duty (GBD), a requirement under the Act. Further, direction within the Local Land Services Plan (2017-2022) states that "any species that poses a biosecurity risk is subject to the GBD".

WHAT IS MY DUTY? Prevent biosecurity risks Eliminate risks Minimise risks As much as is reasonable



GENERAL BIOSECURITY DUTY

HOW DO I FULFILL MY DUTY? By referring to:



- State strategic plans
- · Regional strategies
- Local plans
- Guidelines & advisory material
- Codes of practice & industry standards
- Mandatory measures

ource: DPI, 2019

At a local level, Byron Shire hosts:

- 12 known Weeds of National Significance (WoNS), listed as "Mandatory Measure" for control
- six pest vertebrate species
- one invasive plant categorised in a Biosecurity zone— Bitou bush (*Chrysanthemoides monilifera* subsp. *rotundata*)
- one invasive plant under a Control Order: Tropical soda apple (Solanum viarum).

While certain invasive plant species are notifiable to Rous County Council (i.e. National Alert, Prohibited Matter, Control Order, Regional Recommended Measures and Biosecurity zones), there are in excess of 250 environmental weeds specific to Byron Shire that pose a direct threat to Biodiversity under the *Biodiversity Conservation Act 2016*. In addition, our Shire hosts six pest vertebrate species subject to requirements under the *Biosecurity Act 2015* and the *Local Land Services Act 2013* (five listed as Threatening Processes under the *Biodiversity Conservation Act 2016*), currently managed by Council's Pest Animal Management Plan (2018-2023).

Weeds of National Significance (WoNS):

State objective – Asset Protection – Mandatory Measure (Division 8, Clause 33, Biosecurity Regulation 2017)

A person must not move, sell or import into the State.



22

Methods of control

With herbicide resistance on the rise across the agricultural industry world wide, current science indicates that escalating CO₂ will result in some weed species increasing their tolerance to herbicide control (Storrie, A. 2018, Waryszak et al. 2018, Fernando et al. 2016 & Varanasi et al. 2016). While the majority of herbicide resistant species occur in cropping and agriculture, there are a growing number of grass species on roadsides that are resistant to up to four different herbicide Modes of Action (see page 22) groups (Storrie, 2018). It is therefore evident, that integration across the entire range of control methods will be necessary to face rising CO₂, climatic disruptions, species range alterations and ecosystem service adaptations into the future.



Byron Shire's Chemical-Free Landcare Group currently manages a Crown Land site south of the Surf Life Saving Club in Brunswick Heads.

Established in May 2010, the group has significantly reduced Bitou bush and Coastal tea-tree cover utilising manual control. This group is to be applauded for their long-term commitment and provides an example of what can be accomplished by those in our community motivated to succeed with alternative methods.



Methods include:

- complete removal or extraction used successfully on juvenile Camphor laurel, as well as Lantana, Bitou bush, Mistflower, Crofton weed, Tobacco bush, Slash pine, Climbing nightshade, Coral berry, Passionfruit sp, Siratro, Morning glory, Privet and some grasses (see Appendix 1 for scientific names)
- cutting to reduce extent or seeding may be used on Groundsel and some vines — success varies depending on the location and level of infestation
- solarisation using physical barriers such as black plastic
 or woven weed mat to exclude sunlight, heating the
 soil and preventing or controlling establishment also
 used for hard to control weeds such as Madeira vine and
 Syngonium where the weed is collected and covered in
 black plastic which 'cooks' the vegetative matter over time.

Effective manual control requires specialised knowledge of plant ecology and root type, seed viability and dispersal, growing season and location.

The use of manual controls over the last five years have shown that while some species may be completely removed successfully, it takes a long-term commitment in order to be effective in containment or eradication. Knowledge of seed viability and seeding regimes for specific species is required, as well as methods stimulating seed bank germination to exhaust it (heat, smoke etc.) inhibiting its ability to reproduce.

Mechanical control

In Byron Shire, regimes of slashing or mowing/brush cutting are mainly used to control grasses and some small stature herbs or forbs. However this control method requires on-going repeated treatments as it does not eliminate the weed, only its biomass.



Herbicides

Defined by their Mode of Action (MOA), all herbicides work differently in the way they act upon plants, animals, the soil and in water. With some herbicides only working under specific conditions in conjunction with other additives. Each MOA is grouped together, so where you see "Group B Herbicide" on different labels, the MOA is the same for all herbicides in that group.



Example herbicide group on label

Within the agricultural industry, the recommended methodology to reduce potential for herbicide resistance, is to alternate between different herbicide MOA groups. The increasing resistance to herbicides and their MOA's means we now require a broader range of tools and techniques. Each weed control site must be governed by not only the type of invasive species, but also by a range of contributing factors (e.g. table below) to attain the best result.

On roadsides for example, the dominant issue is Human Health and Safety, where line of sight and road surface deliver safety to all who use the road. However, legislation must also be considered when deciding the best practice methodology for certain weeds. Specific weeds such as Tropical soda apple (*Solanum viarum*) are categorised under a Control Order. All Control Order species have clearly defined legislative requirements which is a ministerial order to be eradicated, destroyed and not be moved.

Simply put, under the *Roads Act 1993* and *Biosecurity Act 2015*, this particular species requires control and there are two methods available — spray or slash. The outcomes are similar, however the risks are not. Under the *Biosecurity Act 2015*, failure to control this particular species comes at a high monetary and environmental cost. Therefore, as the risk of unsuccessful control escalates, the most effective control of this 'control order' species must outweigh the risk.

Did you know

Herbicides are used in bush regeneration at a steadily decreasing rate until the native vegetation recovers, replacing the weeds.

Example of contributing factors for varying controls of Tropical soda apple

| Legislation | Location | Control | Risk | Mitigation | Initial Outcome | Long-term Outcome |
|----------------------|------------|----------------------------------|--|---|---|---|
| Roads Act 1993 | Steep bank | Back pack spray | Possible spray-drift to operator and environment. | Control by operator skill and PPE | >90% weed cover decrease | Limits seed dispersal/area controlled. No enforcement action |
| | | Slash | Danger to operator/ Seed movement to other areas | Safety first-limited slash/Clean down of machine. | Incomplete control/ Moves weed across road/leaves seed bank | Increase in weed cover over area/ Enforcement action. Cost to Council \$K |
| Biosecurity Act 2015 | | Eradicate, destroy, do not move. | Control Order | If not controlled | Enforcement action Cost to Council \$\$K | Increase in weed cover. Increase in cost to control. |

24 Byron Shire Council



Fire

The use of fire to diminish risk by minimising fuel loads results in a reduction of the intensity, speed and flame height of wildfire (Baker, 2016). Ecological burns are further used to achieve Biodiversity outcomes, particularly in vegetation communities that require fire (to stimulate seed germination and reduce canopy cover) and in threatened species habitat (e.g. Koala and Northern bettong) for species recovery and resilience. Ecological burns can maintain a specific ecological assemblage and the critical habitat values required by endangered species (DES, 2017 & Baker, 2016).

Fire as a management tool for weed control was reviewed for specific weeds in NSW. While findings suggest success in reducing biomass and stimulating seed bank germination, the use of fire should only be used where follow-up with other control methods have sufficient resources (Graham and Taylor, 2018). Case studies of Bitou bush for example, highlight the need to integrate a range of control methods that avoid partial treatments, and treatment sequences that may cause the loss of native species (Lindenmayer et al. 2015, Thomas et al. 2006).



Byron Bay Dwarf Graminoid Clay Heath. Source: Andy Baker





Biological control

As part of a long-term solution, the use of biological control for weeds is effective when used as part of an integrated management approach (CSIRO, 2019). Utilising a plant's natural enemies such as insects, mites, rust or fungus, biological control can reduce the cover and extent of a specific weed to a level that is acceptable, where it can then be easily and cost effectively controlled by other methods.

In 2016, the NSW Environmental Trust invested in researching the use of biological control for five specific environmental weeds:

- Balloon vine (*Cardiospermum grandiflorum*)
- Sea spurge (Euphorbia paralias)
- Leaf cactus (Pereskia aculeate)
- Broadleaved pepper-tree (Schinus terebinthifolius)
- Yellow bell (*Tecoma stans*).

While the CSIRO is currently trialling a new biological control agent for Crofton weed — the rust fungus (*Baeodromus eupatorii*); believed to be the only viable option to reduce Crofton weed densities into the future (CSIRO, 2019). The biological control for a number of WoNS including Lantana, Cats claw creeper, Madeira vine and Bitou bush offer real potential for solutions in terms of IPM, with continuing research aimed at trials for the biological control of Tropical soda apple, Prickly pear species (*Cylindropuntia* and *Opuntia* sp) and Mikania vine (Snow et al., 2018).

At a local level, Council has been controlling Salvinia (*Salvinia molesta*) at Water Lily Park in Ocean Shores, with the Salvinia weevil (*Cyrtobagous salviniae*) since October 2018. Initial coverage of the lake area was 100% Salvinia. After six months of bio-control, Salvinia now covers less than 5% of the lake with native Azolla regenerating. On-going management will require a boom across the lake to trap the remaining Salvinia and contain it for manual removal.

26 Byron Shire Council

Steam weeding

As a result of the resolution in 2013, Council has been utilising steam cleaning/weeding as a control in all town centres for weeds on footpaths and around most garden beds. In addition, it is also used to steam clean playgrounds, picnic areas and park equipment in conjunction with mulching and hand weeding.

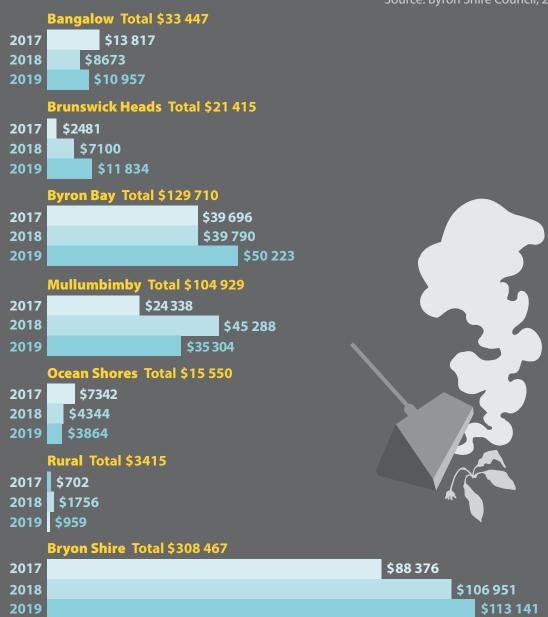
It works by heating water under pressure to 98–103 °C then applying the water to the surface leaves. The heat and force break down the cell structure, killing the crown of the plant within a matter of hours or days. Successful on annuals, this control has little effect on the root system of plants with rhizomes, bulbs or corms, as the boiling water only penetrates to approximately 5 mm below the ground surface. In most situations where the weed crown has died, repeated treatments on a regular basis are necessary to maintain weed free pavements and roadsides.

The initial purchase cost of the steam weeder was \$23 668. The graph on this page shows the cost of operating the steam cleaner/weeder in each financial year, with the increase for 2019 financial year attributed to vehicle hire cost.



Annual cost of steam cleaner/weeder

Source: Byron Shire Council, 2019





1 Pesticide exclusion and minimisation zones

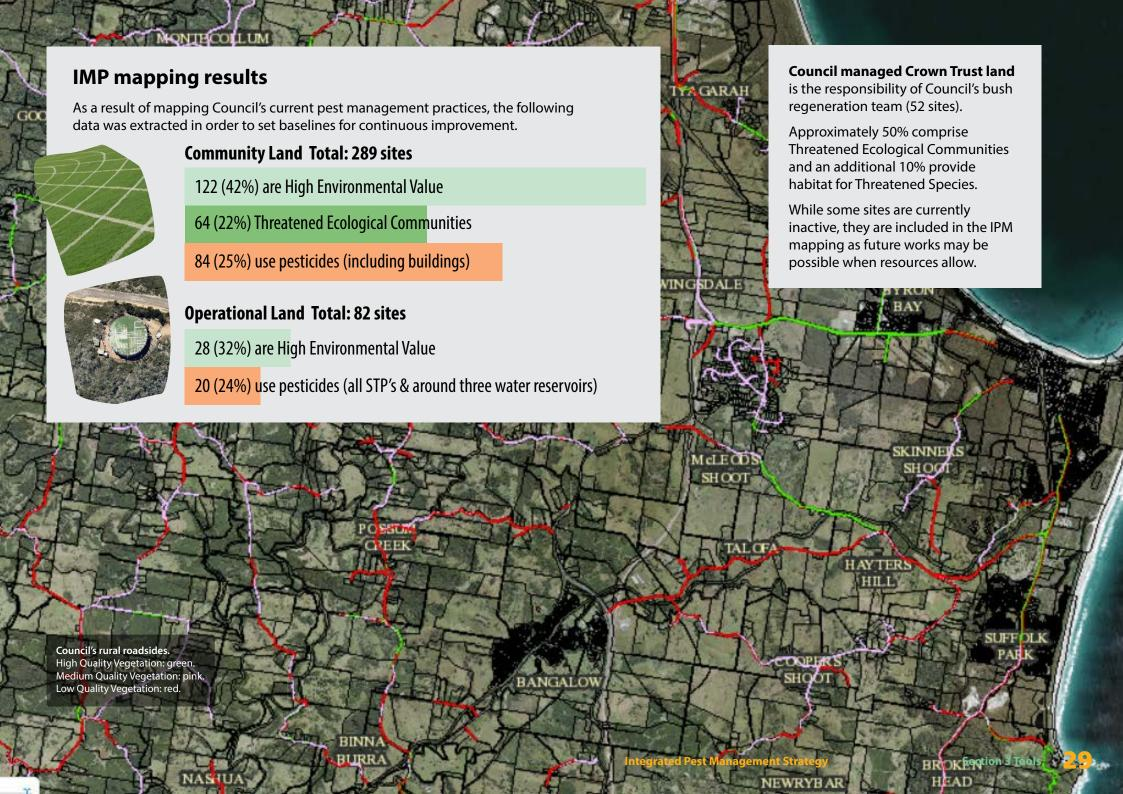
Objective 2 (i) of Council's IPM Policy is to create a digital map of pesticide exclusion and minimisation zones. Current pest management practices on Council owned and managed land informed the criteria for the zones thereby creating the baseline data sets for continuous improvement. All identified land (430 sites) including Operational, Community and Crown Land (where Council act as Trust Manager) are now within Council's mapping program.

Information available to the public on request includes:

- land type Operational, Community or Crown Land
- Pesticides Zones exclusion or minimisation.

Land tenure caveat

Due to the newly enacted *Crown Land Management Act 2016*, the future of Crown Lands where Council is the existing Trust Manager is under review. Consequently, the current IPM mapping (2018) only includes Crown Land actively managed as bush regeneration sites (52 sites), with all other Crown Reserves under Council management excluded. In addition, the sites identified as Crown Land regeneration sites within the IPM mapping have a disclaimer regarding the possibility of future tenure change. Further, community groups on Crown Land are excluded from the IPM mapping, as they have individual agreements with Crown Lands and therefore lie outside of Council jurisdiction.



2 Pesticide Use Decision Tree

As defined in Council's IPM Policy, Objective 2 (ii) was to develop "a set of protocols enabling the use of pesticide in a Pesticide Exclusion

Zone in the event of an emergency or where it is deemed necessary to meet legislative or other obligations". The Pesticide Use Decision Tree includes criteria to enable transparency in the decision process with clearly defined pathways that must be adhered to for any change in current best practice methodology.

3 Pesticide Use Notification Plan

Byron Shire Council developed a Pesticide Use Notification Plan in April 2018. This is a requirement of the NSW Government Pesticides Regulation 2017 (Part 5, Division 2).

The Pesticide Use Notification Plan sets out the requirements under the Regulation for notification of pesticide use. It further defines where, when and how Council will notify the public and what type of pesticides will be used and where.

The information can be found on our website and will be updated regularly.

Chemical Sensitive Register

Certified organic farmers, and residents who are sensitive to chemical herbicides can apply to be placed on Council's Chemical Sensitive Register.

Details will be kept confidential and only used for notifying applicants when proposed herbicide use will occur. Applications for the register can be found on Council's website.

4 Rous County Council

As Byron Shire's regulator, Rous County Council (Rous) base their specific species actions on the Local Land Services Management Plan and will respond to "High Risk" (Prevent) and "High Priority" (Eradicate) weed incursions depending on the risk.

| Rous County Council actions for categorised pest species Source: Rous County Council, 2019 | | | | | | | | | |
|--|--|--|---|--|--|--|--|--|--|
| | Prevent | Eradicate | Contain | Asset Protection | | | | | |
| Category | High risk weeds – not currently present locally | High priority — very limited distribution but significant biosecurity risk | Priority — present in large numbers and or minor biosecurity risk | Present in large numbers where long- term control is not practicable but key assets should be protected. Use of Bio- control programs considered. | | | | | |
| Biosecurity Act tool | Prohibited Matter | Control Order & Mandatory Measure | Biosecurity Zone & Mandatory Measure | Mandatory Measure & WoNS. | | | | | |

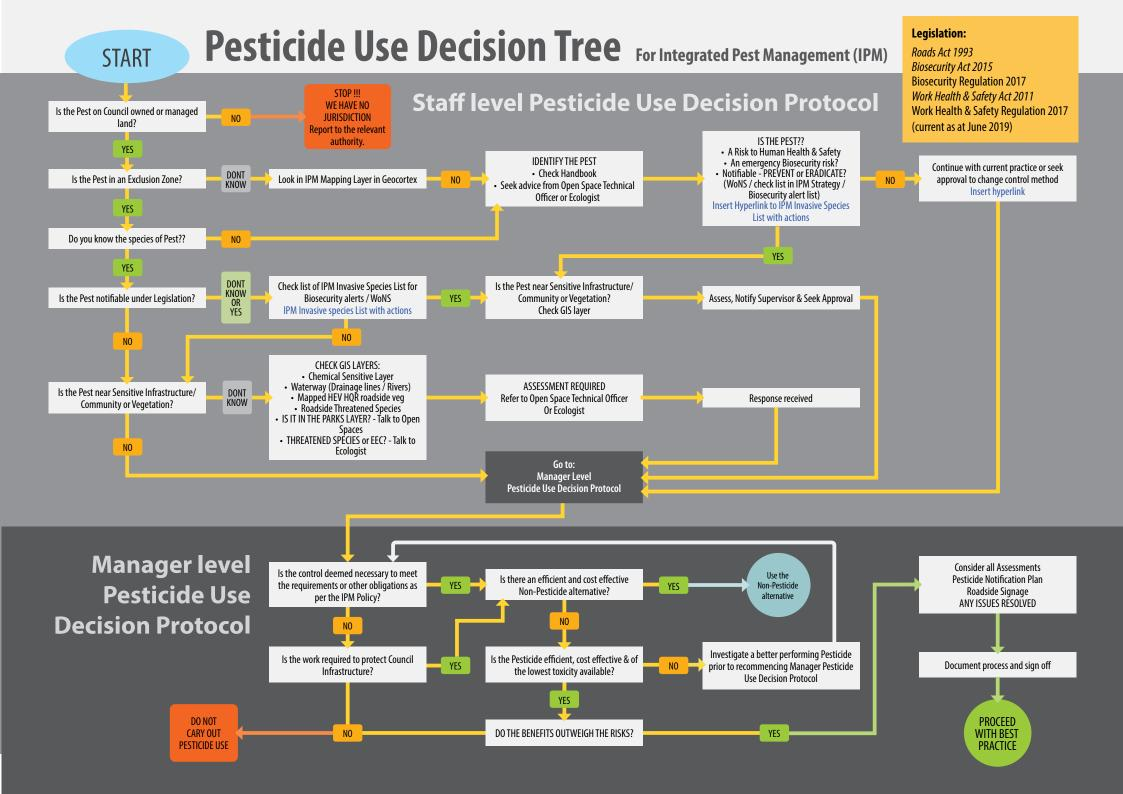
Those at the highest level of risk are species not currently present in our local region or if present, are very limited in distribution. Elimination is therefore an achievable target and practicable over the long term.

Those species listed in containment level are regulated by Rous as well as those within a biosecurity zone. Biosecurity Zone weeds are where the species must be eradicated from the land otherwise penalties and fines apply.

On roadsides, Rous officers are controlling priority species specific to our region (table right) with notifications and herbicide use found on their website.

| Weed species to be co | ontrolled on roadside |
|---------------------------|--|
| Asparagus fern | Asparagus virgatus |
| Bitou bush | Chrysanthemoides monilifera subsp. rotundata |
| Black locust | Robinia pseudoacacia |
| Broad-leaf pepper tree | Schinus terebinthifolius |
| Chinese celtis | Celtis sinensis |
| Chinese tallow tree | Triadica sebifera |
| Cockscomb coral tree | Erythrina crista-galli |
| Devil's fig | Solanum torvum |
| Giant devil's fig | Solanum chryotrichum |
| Giant reed | Arundo donax |
| Glory lily | Gloriosa superba |
| Green cestrum | Cestrum parqui |
| Groundsel bush | Baccharis halimifolia |
| Honey locust | Gleditsia triacoanthos |
| Kudzu | Pueraria lobata |
| Lead tree | Leucaena leucocephala |
| Long-leaf willow primrose | Ludwigia longifolia |
| Moon flower | Ipomoea alba |
| Mysore raspberry | Rubus niveus |
| Mysorec thom | Caesalpinia decapetala |
| Pampas grass | Cortaderia selloana |
| Paper mulberry | Broussonetia papyrifera |
| Seeded banana | Musa ornate or M. velutina |
| Sicklethorn | Asparagus falcatus |
| Tropical soda apple | Solanum viarum |
| Yellow bells | Tecoma stans |

30 Byron Shire Council



5 Actions

The following three goals are to achieve a long-term vision for the IPM Strategy where the underpinning ideology is to increase the resilience of vegetation on Council owned or managed land while addressing Invasive species threats. Delivery of the actions for each objective is prioritised numerically enabling progressive outcomes at five and ten year intervals, and in order to monitor continuous improvement.

Mission: To continuously improve upon and integrate new pest management technologies on Council owned and managed land that increase and facilitate resilience while maintaining human health, biosecurity, infrastructure and our unique biodiversity values across the Shire.

Action table for IPM delivery prioritisation

GOAL 1 Meet all statutory and legislative responsibilities; Biosecurity, Public and Work Health and Safety, NSW *Pesticide Act* and Environmental Protection.

| Objective | Action | Deliverable | Priority |
|---|--|--|------------|
| Develop and deliver Shire wide Integrated Pest Management tools that are current, | 1.1 Complete an audit of the Roadside Vegetation Management Plan (RVMP) and Roadside mapping ensuring the Threatened Species are current and tagged. | 1.1.1 Engage an IPM Officer to implement the IPM Strategy, regularly update the IPM tools and monitor progress. 1.1.2 Integrate the RVMP roadside mapping into Infrastructure Services "Reflect" (on-ground application). 1.1.3 Utilise the mapping to inform all on-ground roadside maintenance. 1.1.4 Update on-ground Roadside Maintenance programs to incorporate IPM practices that align with Council Policies. | 5 year |
| transparent and support human health and the environment. | 1.2 Deliver training to on-ground staff, contractors and support teams on current legislative requirements, weed categories and associated control techniques. | 1.2.1 In conjunction with Rous County Council, provide on-going training in Weed identification and controls for all ground crews at least twice yearly. 1.2.2 Update and provide the Roadside Vegetation Management Booklet to all ground crew staff and in all vehicles used on Roadside Maintenance. 1.2.3 Instigate a protocol for briefing contractors who work on Roadside Maintenance that aligns with IPM procedures. 1.2.4 Adopt the National Standards for ecological restoration to ensure roadside maintenance programs incorporate correct methodology around High Quality Vegetation, Communities and the protection of Threatened Species. 1.2.5 Adopt the Pesticide Use form currently in use by Open Space alongside the Pesticide Notification actions for roadside on-ground works. | 5 year |
| | 1.3 Continue to liaise with local agencies, government and interest groups on alternative control methods and share methodologies and trialled alternatives across stakeholder groups. | 1.3.1 Maintain the IPM Working group meetings for information sharing twice yearly with Council representatives to include Parks, Works, Utilities and Landcare.1.3.2 Update the Invasive Species list on Council's website with relevant control techniques as they become available. | 10 year |
| | 1.4 Maintain Roadside vegetation to ensure public health and safety requirements and protection of infrastructure and assets. | 1.4.1 Progressively increase the km covered by roadside maintenance programs on a yearly basis through adopting IPM practices while reducing the use of herbicides by Year 5 review. 1.4.2 Provide on-going training to key on-ground staff on methods that reduce pesticide use through: Timing, using a variety of controls, encouraging certain species and or replacing invasive species by incorporating Australian Standards restoration techniques (e.g. replacing roadside grasses with low stature species over time). 1.4.3 Update and maintain the Chemical Sensitive layer within Council's mapping program and incorporate this layer into "Reflect" to enable on-ground crews information sharing. | 10 year |
| | 1.5 Ensure compliance with current legislative requirements through partnerships across land tenure, state agencies and neighbouring LGA's. | 1.5.1 Enable mapping and reporting protocols in conjunction with Rous County Council for early detection and on-going monitoring of invasive species. | 10 year |

32 Byron Shire Council

GOAL 2 Continuously improve best practice IPM techniques on council owned and managed land and continue to reduce pesticide use in minimisation zones.

| Objective | Action | Deliverable | Priority |
|---|--|---|------------|
| Establish a long- term commitment to Integrated Pest Management practices that continuously improve upon and update to adopt new technology and horticultural best practice as they become | 2.1 Incorporate and acknowledge new technologies as they become available including but not limited to bio-controls, manual and mechanical controls, fire and lower or zero toxicity pesticides. | 2.1.1 Conduct formal trials of alternative technologies on a site by site basis that are under-pinned by proven up-to-date scientific methods and results. 2.1.2 Conduct formal trials of restoration techniques that reduce herbicide use over time on Council owned or managed land particularly on rural roadsides. | 5 year |
| | 2.2 Instigate robust weed mapping to include all WoNS on council owned and managed land. | 2.2.1 Progressively introduce weed mapping protocols for roadside maintenance applications that will cross over into Local Land Services mapping programs. 2.2.2 Incorporate an Invasive Species layer in Council's Geocortex mapping which aligns with Local Land Services Statewide weed mapping. | 10 year |
| available. | 2.3 Establish, document and adopt practices that reduce invasive species development and spread. | 2.3.1 Develop record keeping proformas to collate data for pest species and their actions across Council owned and managed land. 2.3.2 Continue to monitor pesticide use and report on a yearly basis enabling continuous improvement for all Council bush regeneration sites and implement the same monitoring and reporting procedures for roadside maintenance. 2.3.3 Incorporate Australian Standards restoration techniques on all High Quality roadside vegetation as per the RVMP & aligning with "Small Steps to Healthier Roadsides". 2.3.4 Actively manage Crown and Council bush regeneration sites to maintenance levels before instigating new on-ground works within budgetary constraints. 2.3.5 Collate and share data with other LGAs and Rous County Council on species movement and emergency procedures. 2.3.6 Actively seek funding opportunities for habitat restoration of TECs and Threatened Species. | 10 year |

| GOAL 3 Improve | community engagement by providing re | levant and up to date information on Invasive species and their control methods. | | |
|--|---|--|-----------------|--|
| Objective | Action | Deliverable | Priority | |
| Maintain and improve transparency of pesticide use and efforts to cease or minimise pesticides on Council owned or managed land. | 3.1 Maintain, review and update BSC Pesticide Use Notification Plan in accordance with BSC IPM Policy and Strategy. | 3.1.1 Audit the current Chemical Sensitive Register and update to current, including all registered organic farms.3.1.2 Update the Pesticide Use Notifications on Council website on a regular basis. | | |
| | 3.2 Maintain, review and update the Council's Invasive Plant Species list and control methods for listed WoNS. | 3.2.1 On a yearly basis ensure Council's Invasive Plant Species List published on the website is current and updated and information is sent to relevant Landcare groups. 3.2.2 Facilitate community workshops for information sharing, current best practice, new technologies for trial and citizen science activities (e.g. WoNS survey). | | |
| | 3.3 Engage with local community groups, residents and visitors to inform and prevent the introduction of Invasive species to Byron Shire. | 3.3.1 Provide information on the Shire's worst weeds on Council's website, Facebook page, front desk and real estates. 3.3.2 Support rural landowners to control invasive species on roadsides utilising the Goonengerry Landcare model and National Standards for Ecological Restoration on a trial basis. 3.3.3 Promote the use of green organics waste bins to reduce garden dumping in the bush. | 5 year | |

References

Baker, A.G. (2016) *Hazard Reduction Burn Guidelines for Koala Habitat on the Tweed Coast*'. Unpublished report to Tweed Shire Council, Wildsite Ecological Services, Mullumbimby, NSW.

Byron Shire Council (2018) Byron Shire Integrated Pest Management Directions Document: A case for continuous improvement. Byron Shire Council, Mullumbimby, NSW. Available at: https://byron.infocouncil.biz/Open/2018/04/OC_19042018_AGN_774_files/OC_19042018_AGN_774_Attachment 5044 1.PDF

Byron Shire Council (2018) *Byron Shire Council Integrated Pest Management Policy 2018*. Byron Shire Council, Mullumbimby. Available at: https://www.byron.nsw.gov.au/Council/Your-right-to-Council-information/Policies/Integrated-Pest-Management-Policy

Byron Shire Council (2019) *Byron Shire Council Biodiversity Conservation Strategy* (internal draft). Byron Shire Council, Mullumbimby.

Craik, W., Palmer, D. and Sheldrake, R. (2017) *Priorities for Australia's biosecurity system. An independent review of the capacity of the national biosecurity system and its underpinning Intergovernmental Agreement.*Department of Agriculture and Water Resources. Canberra, ACT.

CSIRO (2018) *Cape Grim Greenhouse 2 data*. Accessed 07/01/2019 at: https://www.csiro.au/en/Research/OandA/Areas/Assessing-our-climate/Latest-greenhouse-gas-data

CSIRO (2019) *Invasive species and diseases*. Accessed 22/01/2019 at: https://www.csiro.au/en/Research/BF/Areas/Invasive-species-and-diseases/Biological-control

DECCW, (2010) *Priorities for Biodiversity Adaptation to Climate Change*. Department of Environment, Climate Change and Water NSW, Sydney. Available at: https://www.environment.nsw.gov.au/-/media/OEH/Corporate-Site/Documents/Animals-and-plants/Threatened-species/climate-change-biodiversity-adaptation-priorities-10771.pdf

Department of Agriculture and Water (2017) *Australian Weeds Strategy 2017-2027*. Invasive plants and Animals Committee. Commonwealth of Australia. Available at: http://www.agriculture.gov.au/SiteCollectionDocuments/pests-diseases-weeds/consultation/aws-final.pdf

Department of Environment and Science (2017) Field guide for managing fire in northern bettong habitat. State of Queensland. Available at: https://environment.des.qld.gov.au/wildlife/threatened-species/documents/guideline-managing-fire-northern-bettong-habitat.pdf

Duursama, D.E., Gallagher, R.V., Rofer, E., Hughes, L., Downey, P.O.and Leishman, M.R. (2013) Next-Generation Invaders? Hotspots for Naturalised Sleeper Weeds in Australia under Future Climates. *PLOS one*, 8, Issue 12: Accessed 16/01/2019 at: e84222. Doi10.1371/journal.pone.0084222

Fernando, N., Manalil, S., Florentine, S.K., Chauhan, B.S. and Seneweera, S. (2016) Glyphosate Resistance of C_3 and C_4 Weeds under Rising Atmospheric C_4 . Frontiers in Plant Science, 7, Article 910.

Fleming, P.J.S., Ballard, G., Reid, N.C.H. and Tracey, J.P (2017) Invasive species and their impacts on agri-ecosystems: issues and solutions for restoring ecosystem processes. *The Rangeland Journal*, 39, (523-535), CSIRO Publishing.

Graham, M. and Taylor, K. (2018) *Fire, Weeds and the Native Vegetation of New South Wales*. Hotspots Fire Project. Available at: http://hotspotsfireproject.org.au/download/fire-weeds-and-native-vegetation-of-nsw.pdf

i.d Consulting (2018) *Byron Shire Council – Tourism scale and impact analysis*. Byron Shire Council. Mullumbimby, NSW.

Jackson WJ, Argent RM, Bax NJ, Bui E, Clark GF, Coleman S, Cresswell ID, Emmerson KM, Evans K, Hibberd MF, Johnston EL, Keywood MD, Klekociuk A, Mackay R, Metcalfe D, Murphy H, Rankin A, Smith DC, Wienecke B (2016). Overview: Overview of resilience of biodiversity. In: *Australia state of the environment 2016*, Australian Government Department of the Environment and Energy, Canberra. Available at: https://soe.environment.gov.au/theme/overview/biodiversity/topic/overview-resilience-biodiversity, DOI 10.4226/94/58b65510c633b

Invasive Plants and Animals Committee (2016) *Australian Weeds Strategy* 2017-2027. Department of Agriculture and Water Resources, Canberra, ACT.

Invasive Species Council (2018) *Protect Australia from deadly invasive species: Election priorities for national biosecurity 2019.* Invasive Species Council. Fairfield, VIC.

Kearney, S.G., Cawardine, J., Reside, A.E., Fisher, D.O., Maron, M., Doherty, T.S., Legge, S., Silock, J., Woinarski, J. C. Z., Garnett, S.T., Wintle, B.A. and Watson, J.E.M. (2018) The threats to Australia's imperilled species and implications for a national conservation response. *Pacific Conservation Biology*. CSIRO Publishing.

Lindenmayer, D.B., Wood, J., MacGregor, C., Buckley, Y.M., Dexter, N., Fortescue, M., Hobbs, R.J., Catford, J.A. (2015). A long-term experimental case study of the ecological effectiveness and cost effectiveness of invasive plant management in achieving conservation goals: bitou bush control in Booderee National Park in eastern Australia. *PLoS ONE*, vol. 10, issue 6: e0128482. Accessed 21 January 2019 at https://doi.org/10.1371/journal.pone.0128482.

Low, T. (2017) INVASIVE SPECIES A leading threat to Australia's wildlife. Invasive Species Council. Available at: https://invasives.org.au/download/reports/

McLeod, R. (2018) *Annual Costs of Weeds in Australia*. eSYS Development Pty Limited. Centre for Invasive Species Solutions, Canberra.

North Coast Local Land Services (2017) *North Coast Regional Strategic Weed Management Plan 2017-2022*. North Coast Local Land Services. Available at: www.northcoast.lls.nsw.gov.au

North Coast Local Land Services (2018) *North Coast Regional Strategic Pest Animal Management Plan 2018-2023*. North Coast Local Land Services. Available at: www.northcoast.lls.nsw.gov.au

NSW DPI (2018) *NSW Invasive Species Plan 2018-2021*. Available at: https://www.dpi.nsw.gov.au/__data/assets/pdf_file/0003/807753/InvasiveSpeciesPlan2018.pdf

NSW DPI (2019) General Biosecurity Duty with diagram accessed 15/01/2019 at: https://www.dpi.nsw.gov.au/__data/assets/pdf_file/0006/722886/General-biosecurity-duty-with-diagram.pdf

NSW DPI (2013) *NSW Biosecurity Strategy 2013-2021*. Available at: https://www.dpi.nsw.gov.au/__data/assets/pdf_file/0005/838661/NSW-biosecurity-strategy-2013-2021.pdf

NSW Office of Environment and Heritage (2018) *Biodiversity Conservation Investment Strategy 2018: A strategy to guide investment in private land conservation*. Office of Environment and Heritage, Sydney, NSW.

Scott, J.K., Webber, B.L. Murphy, H., Ota, N., Kriticos, D.J. and Loechel, B. (2014) *AdaptNRM Weeds and Climate Change: supporting weed management adaptation*. CSIRO. Available at: https://adaptnrm.csiro.au/wp-content/uploads/2014/08/Adapt-NRM_M2_WeedsTechGuide_5.1_LR.pdf

Standards Reference Group SERA (2017) *National Standards for the Practice of Ecological Restoration in Australia. Second Edition*. Society for Ecological Restoration Australasia. Available from URL: www.seraustralasia.com

Storrie, A. (2018) The challenges of herbicide resistance in non-agricultural weed management systems. 21st Australasian Weeds Conference. Available from URL: http://caws.org.nz/old-site/awc/2018/awc201813231.pdf

Snow, E.L., Jones, P., Riding, N. and Dat, M. (2018) Promising new biological control agents for Queensland. 21st Australasian Weeds Conference. Available from URL: http://caws.org.nz/old-site/awc/2018/awc201812261. pdf

Thomas, J., Hofmeyer, D. and Benwell, A.S (2006) Bitou bush control (after fire) In Bundjalung National Park on the New South Wales North Coast. *Ecological Management and Restoration*. 7,(2), (79-92).

Varanasi, A., Prasad, P.V and Jugulam, M. (2016) Impact of Climate Change Factors on Weeds and Herbicide Efficacy. Advances in *Agronomy*, 135, (107-146), Elsevier.

Waryszark, P., Lenz, T.I., Leishman, M.R. and Downey, P.O. (2018) Herbicide effectiveness in controlling invasive plants under elevated 2: Sufficient evidence to rethink weeds management. *Journal of Environmental Management*. 226, (400-407), Elsevier.

Appendix 1: Byron Shire Council Invasive Plant Species List

| Scientific name | Common name | Biosecurity | Rous | Biodiversity Threat | Flowers/seeds | Control | Adverse impacts |
|--------------------------------------|---------------------|-------------------|------|------------------------|-----------------|-----------------|--|
| Acacia saligna | Golden wattle | | | N | Spring | Herb | Highly invasive native to WA/displaces and impacts EEC's |
| Acetosa sagittata | Turkey rhubarb | GBD | | Υ | Nov-April | Herb | Smothers trees and vegetation |
| Ageratina adenophora | Crofton weed | GBD | | Υ | Spring & Summer | Manual/Bio/Herb | Poisonous to horses/aggressive invader |
| Ageratina riparia | Mistflower | GBD | | Υ | Winter-Spring | Manual/Bio/Herb | Displaces native vegetation and can displace native animals |
| Ailanthus altissima | Tree of Heaven | GBD | | Υ | Spring-Summer | Herb | Allergic & irritant/Forms thickets/outcompetes native vegetation |
| Alternanthera philoxeroides | Alligator Weed | WoNS/MM/PM | Υ | Υ | | | |
| Andropogon gayanus | Gamba grass | WoNS/PM | Υ | N | | | |
| Andropogon virginicus | Whisky grass | | | Υ | Autumn-Summer | Herb | Highly invasive/threatens EEC and Biodiversity |
| Annona glabra | Pond apple | WoNS/PM | Υ | N | | | |
| Anredera cordifolia | Madeira vine | WoNS/MM | Υ | Υ | Spring-Autumn | Bio/Herb | Smothers trees and vegetation, can kill large canopy trees |
| Araujia sericifera | Moth vine | GBD | | Υ | Summer-Autumn | Herb | Poisonous/sap is irritant/smothers trees and vegetation |
| Archontophoenix alexandre | Alexander palm | | | N | Spring-Summer | Herb | Displaces native vegetation and can displace native animals |
| Ardisia crenata | Coral berry | | | N | Autumn | Herb | Rapidly colonises and reduces native vegetation |
| Ardisia elliptica | Shoebutton ardisia | RRM | Υ | N | | Herb | Rapid colonisation displaces natives |
| Aristolochia elegans | Duthman's pipe | | | Υ | Summer | Herb | Impact to endangered butterfly/smothers trees and vegetation |
| Arundo donax | Elephant's grass | RRM | Υ | Υ | | | |
| Asparagus aethiopicus | Ground Asparagus | WoNS/MM | Υ | Υ | Spring-Autumn | Manual/Herb | Smothers trees and native vegetation |
| Asparagus africanus | Asparagus fern | WoNS/MM | Υ | Υ | Spring-Summer | Herb | Smothers trees and native vegetation |
| Asparagus asparagoides | Bridal creeper | WoNS/RRM/MM | Υ | Υ | | Herb | Smothers trees and vegetation |
| Asparagus declinatus | Bridal veil creeper | WoNS/PM | Υ | N | | Herb | Smothers trees and vegetation |
| Asparagus falcatus | Sicklethorn | RRM | Υ | N | | | |
| Asparagus macowanii var. zuluensis | Ming asparagus fern | RRM | Υ | N | | | |
| Asparagus plumosus | Climbing asparagus | WoNS/MM | Υ | Υ | Spring-Autumn | Manual/Herb | Smothers trees and native vegetation in all strata |
| Asparagus scandens | Snakefeather | MM | Υ | Υ | Summer | Herb | Smothers understory and inhibits native recruitment |
| Asparagus virgatus | Broom asparagus | RRM * | Υ | N | All year | | |
| Asystasia gangetica subsp. micrantha | Chinese violet | RRM | Υ | Υ | | | |
| Austrocylindropuntia cylindrica | Cane cactus | WoNS/MM | Υ | N | | Herb | Causes injury and displaces natives |
| Austrocylindropuntia sp. | Prickly pears | MM | Υ | Υ | | Herb | Causes injury and displaces natives |
| Axonopus fissifolius | Narrow carpet grass | | | Υ | Summer | Herb | Mat forming/displaces native grasses |
| Baccharis halimifolia | Groundsel | RRM * | Υ | Υ | Autumn | Manual/Herb | Highly invasive/toxic to livestock |
| Barleria repens | Coral creeper | | | N | Summer-Winter | Herb | Rapidly invades disturbed areas and displacing natives. |
| Bassia scoparia | Kochia | National alert/PM | Υ | N | | | |
| Berberis Iomariifolia | Mahonia | RRM | Υ | N | | | |

| Bidens spp. | Bidens | | | Υ | All year | Manual/Herb | Quickly establishes after disturbance |
|---|--------------------------|-------------------|---|---|-----------------|---------------------------|--|
| Broussonetia papyrifera | Paper mulberry | RRM | Υ | N | | | |
| Brugmansia x candida | Angels trumpet | | | Υ | | | Toxic to humans |
| Bryophyllum delagoense | Mother of millions | GBD | | Υ | All year | Manual/Fire/Bio/Herb | Toxic to humans, pets and livestock/rapidly colonises |
| Bryophyllum pinnatum | Resurrection plant | | | N | All year | Manual/Herb | $Forms\ dense\ stands\ outcompeting\ natives\ and\ preventing\ regeneration$ |
| Buddleia sp. | Buddleia | | | N | Summer-Autumn | Herb | Can cause allergies/dust |
| Cabomba caroliniana | Cabomba | WoNS/MM/RRM * | Υ | Υ | | | |
| Caesalpinia decapetala | Mysore thorn | RRM * | Υ | Υ | | Manual/Herb | Smothers trees and native vegetation/restricts access |
| Callisia sp. | Basketplant | | | N | Winter-Spring | Manual/Herb | Outcompetes and smothers native vegetation |
| Calyptocarpus vialis | Creeping cinderella weed | | | N | Winter-Spring | Manual/Herb | Invades understorey on riparian |
| Canna indica | Canna lily | GBD | | Υ | Spring-Summer | Herb | Vigorous clumper/displaces natives |
| Cardiospermum grandiflorum | Balloon vine | GBD | | Υ | Summer-Winter | Herb | Smothers trees and vegetation |
| Cardus nutans subsp. nutans | Nodding thistle | GBD | | N | | Manual/Bio/Herb | Agressively outcompetes/displaces/invades |
| Cecropia | Cecropia sp. | RRM | Υ | N | | | |
| Celtis sinensis | Chinese celtis | RRM * | Υ | N | | Manual/Herb | Rapidly colonises and dominates |
| Cenchrus clandestinum | Kikuyu | | | Υ | Perennial | Herb | Aggressively outcompetes native grasses |
| Cenchrus echinatus | Mossman river grass | GBD | | Υ | All year | Herb | Aggressively outcompetes native grasses |
| Cenchrus longispinus | Spiny burrgrass | GBD | | Υ | Summer | Herb | Agressively outcompetes native grasses |
| Cenchrus purpurea | Banner grass | | | N | | Manual/Herb | Rapidly colonises and dominates all vegetation |
| Cenchrus setaceus | Fountain grass | GBD | | Υ | All year | Herb/Manual | Agressively invades and outcompetes native vegetation |
| Cenchrus spinifex | Spiny burrgrass | GBD | | Υ | Summer | Herb | Agressively outcompetes native grasses |
| Centaurea stoebe subsp. micranthos | Spotted knapweed | PM | Υ | N | | | |
| Centaurea x moncktonii | Black Knapweed | PM | Υ | N | | | |
| Cestrum nocturnum | Night jasmine | | | N | Spring-Summer | Herb/Manual | Forms thickets displacing native vegetation |
| Cestrum parqui | Green cestrum | RRM * | Υ | Υ | | Manual/Herb/Mulch/Supress | Highly toxic to humans and animals |
| Chloris gayana | Rhodes grass | | | Υ | Summer-Autumn | Herb/Manual | Highly invasive/smothers ground covers |
| Chromolaena odorata | Siam weed | National alert/PM | Υ | N | | | |
| Chrysanthemoides monilifera subsp. monilifera | Boneseed | WoNS/MM/C.O. | Υ | Υ | Autumn | Bio/Herb | Aggressive invader/displaces native vegetation |
| Chrysanthemoides monilifera subsp. rotundata | Bitou Bush | WoNS/Bio Zone | Υ | Υ | Autumn | Manual/Bio/Herb/Fire | Coastal dune invader/displaces native vegetation |
| Cinnamomum camphora | Camphor laurel | GBD | | Υ | Autumn & Winter | Manual/Herb/Fire | Mildly toxic to humans, suppresses natives |
| Clidemia hirta | Kosters curse | PM | Υ | N | | | |
| Colocasia esculenta | Taro | | | Υ | Winter-Summer | | Forms monocultures outcompeting natives |
| Commelina benghalensis | Hairy commelina | | | N | All year | Herb | Smothers trees and vegetation |
| Cortaderia jubata | Purple pampas grass | RRM | Υ | Υ | | | |
| Cortaderia selloana | Pampas grass | RRM | Υ | Υ | | Herb | Outcompetes native vegetation |
| Crataegus monogyna | Hawthorn | GBD | | Υ | | Herb | Invasive |
| Crocosmia x crocosmiiflora | Montbretia | GBD | | Υ | | Manual/Herb | Displaces natives |
| Cryptostegia grandiflora | Rubber vine | WoNS/PM | Υ | Υ | | | |

| Cuphea carthagenensis | Cuphea | | | N | All year | Herb | Rapidly colonises/highly invasive |
|----------------------------|-------------------------|--------------------|---|---|---------------------|------------------|---|
| Cylindropuntia fulgida | Boxing glove cactus | WoNS/MM | Υ | Υ | | Bio/Herb | Causes injury and displaces natives |
| Cylindropuntia imbricata | Rope pear | WoNS/MM | Υ | Υ | | Bio/Herb | Causes injury and displaces natives |
| Cylindropuntia rosea | Hudson pear | WoNS/MM | Υ | Υ | | Bio/Herb | Causes injury and displaces natives |
| Cylindropuntia spp. | Prickly pears | WoNS/MM | Υ | Υ | | Bio/Herb | Causes injury and displaces natives |
| Cyperus teneristolon | Cyperus | National alert/GBD | | Υ | | | |
| Cytisus scoparius | Scotch broom | WoNS/MM/RRM | Υ | Υ | Spring/Summer | Herb/Manual/Fire | Toxic to humans/forms thickets |
| Delairea odorata | Cape Ivy | GBD | | Υ | Winter-Spring | Herb | Smothers trees and vegetation |
| Desmodium intortum | Green-leaved desmodium | | | N | Autumn-Spring | Herb | Smothers trees and vegetation |
| Desmodium uncinatum | Velcro plant | | | N | Summer-Autumn | Herb | Smothers trees and vegetation |
| Digiteria sp. | Grass | | | N | Summer | Herb | Dominates and outcompetes |
| Dioscorea bulbifera | Aerial yam | | | N | Summer-Autumn | Herb | Invasive climber and scrambler |
| Dolichandra unguis-cati | Cats claw creeper | WoNS/MM | Υ | Υ | Spring-Summer | Bio/Herb | Smothers trees and vegetation, can kill large canopy trees |
| Dovyalis caffra | Kei apple | RRM | Υ | N | | | |
| Duranta repens | Duranta | | | N | Winter | Herb | Poisonous to humans and animals/Rapid coloniser/displaces natives |
| Echinochloa polystachya | Aleman grass | RRM | Υ | Υ | | | |
| Egeria densa | Leafy elodea | GBD | | Υ | Vegetative | Remove & dry | Escapee that will choke waterways |
| Ehrharta erecta | Panic veldtgrass | | | Υ | Spring-Summer | Herb | Forms dense stands and outcompetes native groundcovers |
| Eichhornia azurea | Anchored water hyacinth | PM | Υ | Υ | | | |
| Eichhornia crassipes | Water hyacinth | WoNS/MM/Bio zone | Υ | Υ | | | |
| Elephantopus mollis | Tobacco weed | RRM | Υ | N | | | |
| Eleusine indica | Crowsfoot grass | | | N | All year | Herb | Highly invasive |
| Equisetum spp. | Horsetails | National Alert/RRM | Υ | Υ | | | |
| Eragrostis curvula | African lovegrass | GBD | | Υ | Summer | Herb/Fire | Forms monocultures and outcompetes native vegetation |
| Eriobotrya japonica | Loquat | | | N | Autumn | Herb | Rapid coloniser/displaces natives |
| Erythrina crista-galli | Cockspur coral-tree | RRM * | Υ | Υ | Spring-Summer | Herb | Potential to clog waterways |
| Erythrina sykesii | Coral tree | | | Υ | NA Rhizome/fragment | Herb | Potential to clog waterways |
| Eucalyptus torelliana | Cadaghi | | | Υ | Spring-Summer | Herb | Displaces native/modifies floristic diversity |
| Eugenia uniflora | Brazilian cherry | | | N | ? | Herb | Rapid coloniser/displaces natives |
| Euphorbia cyathophora | Painted spurge | | | | All year | Manual/Herb | Rapid coloniser/displaces natives |
| Euphorbia paralias | Sea spurge | RRM | Υ | N | | | |
| Fraxinus griffithi | Himalayan ash | | | N | Summer & Autumn | Manual & Herb | Outcompetes and displaces native vegetation |
| Genista linifolia | Flax-leaf broom | WoNS/MM | Υ | Υ | | | |
| Genista monspessulana | Cape broom | WoNS/MM/RRM | Υ | Υ | | | |
| Gleditsia triacanthos | Honey locust | RRM * | Υ | Υ | Summer | Herb | Rapid coloniser/outcompetes native vegetation |
| Gloriosa superba | Glory lily | RRM * | Υ | Υ | Summer-Winter | Herb | Highly toxic to humans and animals |
| Gomphocarpus fruticosus | Narrow-leaf cotton bush | | | N | Spring-Summer | Manual/Herb | Forms dense thickets reducing native vegetation |
| Gymnocoronis spilanthoides | Sengal tea plant | National alert/RRM | Υ | Υ | | | |

| Hedera helix | lvy | | | Υ | Summer | Herb | Smothers and outcompetes natives |
|---------------------------------------|---------------------------|--------------------|---|---|-----------------|----------------------|--|
| Hedychium gardnerianum | Ginger lily | GBD | | N | | Manual/Herb | Smothers and outcompetes natives |
| Heliotropium amplexicaule | Blue heliotrope | RRM | Υ | Υ | | | |
| Heteranthera reniformis | Kidney-leaf mud plantain | RRM | Υ | Υ | | | |
| Heteranthera zosterifolia | Water star grass | RRM | Υ | N | | | |
| Hieracium aurantiacum | Orange hawkweed | National Alert/PM | Υ | Υ | | | |
| Hieracium sp. | Hawkweeds | PM | Υ | N | | | |
| Hydrocotyle ranunculoides | Hydrocotyle/pennywort | PM | Υ | Υ | | Herb | |
| Hygrophila costata | Hygrophila | RRM * | Υ | Υ | | Herb | |
| Hygrophila polysperma | East Indian hygrophila | RRM * | Υ | Υ | | Herb | |
| Hymenachne amplexicaulis | Hymenachne | WoNS/RRM*/MM | Υ | Υ | | Herb | Chokes water ways and displaces flora & fauna |
| Hyparrhenia hirta | Coolatai grass | GBD | | Υ | Spring/Summer | Herb/Manual | Forms dense grouncover displacing native flora and fauna |
| Hypericum perforatum | St John's wort | GBD | | Υ | Nov-March | Bio/Herb | Poisonous to livestock |
| Hypoestes phyllostachya | Freckle face | GBD | | Υ | Spring-Autumn | Herb | Smothers and outcompetes natives |
| Inga edulis | Icecream bean | | | N | | Herb | |
| Ipomoea alba | Moonflower | RRM* | Υ | Υ | Spring-Autumn | Herb | |
| Ipomoea cairica | Coastal morning glory | GBD | | Υ | All year | Manual/Herb | Smothers trees and vegetation |
| Ipomoea indica | Purple morning glory | GBD | | Υ | Spring-Autumn | Herb | Toxic to humans/smothers vegetation |
| Ipomoea purpurea | Morning glory | GBD | | Υ | | Herb | Smothers trees and vegetation |
| Jacaranda mimosifolia | Jacaranda | | | N | November | Herb | Shades out native vegetation limiting natural regeneration |
| Jatropha gossypiifolia | Belly-ache bush | WoNS/MM | Υ | N | | | Highly toxic to humans and stock/sap causes dermatitis |
| Juglans ailantifolia | Japanese walnut | RRM | Y | N | | | |
| Koelreuteria elegans subsp. formosana | Golden rain tree | National alert/GBD | | Υ | | Herb | Out competes natives |
| Lagarosiphon major | Lagarosiphon | National alert/PM | Υ | Υ | | Herb | Chokes waterways causing environmental damage |
| Lantana camara | Lantana | WoNS/MM | Υ | Υ | Nov-June | Manual/Bio/Herb/Fire | Poisonous to humans and livestock/outcompetes natives |
| Lantana montevidensis | Creeping lantana | | | N | All year | Manual/Herb | Highly invasive displacing native vegetation |
| Leptospermum laevigatum | Coastal tea tree | | | N | August-October | Herb | Displaces local native vegetation |
| Leucaena leucocephala | Lead tree | RRM * | Υ | N | | | |
| Ligustrum lucidum | Large-leaf privet | GBD | | Υ | Autumn/Winter | Manual/Herb | Allergies in humans/rapidly dominates |
| Ligustrum sinense | Small-leaved privet | GBD | | Υ | Autumn/Winter | Manual/Herb | Allergies in humans/rapidly dominates |
| Limnobium laevigatum | Frogbit | PM | Υ | Υ | | | |
| Limnobium spongia | Spongeplant | PM | Υ | Y | | | |
| Limnocharis flava | Yellow burrhead | PM | Υ | Υ | | | |
| Lonicera japonica | Japanese honeysuckle | GBD | | Υ | Autumn-Spring | Herb | Toxic to humans, smothers & suppresses natives |
| Ludwigia longifolia | Long-leaf willow primrose | RRM * | Υ | N | | | |
| Ludwigia peruviana | Ludwigia | RRM | Υ | Υ | | | |
| Lycium ferocissimum | African boxthorn | WoNS/MM | Υ | Υ | Spring & Summer | Manual+ Herb | Toxic to humans/aggressive invader/allows pests to breed |
| Macroptilium atropurpureum | Siratro | GBD | | N | Spring-Autumn | Manual/Herb | Smothers trees & vegetation |

| Melinis minutiflora | Molasses grass | | | Υ | All year | Manual/Herb | Outcompetes native grasses |
|--------------------------|------------------------|--------------------|---|---|-----------------|------------------|---|
| Melinis repens | Red natal grass | | | N | All year | Manual/Herb | Outcompetes native grasses |
| Miconia sp. | Miconia | PM | Υ | N | | | |
| Mikania micrantha | Mikania vine | PM | Υ | N | | | |
| Mimosa pigra | Mimosa | PM | Υ | N | | | |
| Murraya paniclata | Murraya | GBD | | N | Winter-Spring | Herb | Rapidly colonises and dominates |
| Myriophyllum aquaticum | Parrots feather | GBD | | N | Spring & Summer | Manual/Bio/Herb | Chokes waterways altering flow & habitat |
| Myriophyllum spicatum | Eurasian water milfoil | PM | Υ | Υ | | | |
| Nassella neesiana | Chilean needle grass | WoNS/MM | Υ | Υ | Summer & Autumn | Fire/Herb | |
| Nassella tenuissima | Mexican feather grass | PM | Υ | N | | | |
| Neonotonia cordifolia | Glycine | | | N | Spring/Summer | Herb | Highly invasive smothering all strata |
| Nephrolepis cordifolia | Fishbone fern | GBD | | N | | Herb | Native but can be invasive |
| Neptunia oleracea | Water mimosa | RRM | Υ | N | | | |
| Nerium oleander | Oleander | GBD | | N | Summer | Herb | Highly poisonous to humans |
| Nymphaea sp. | Waterlily | GBD | | Υ | | Herb | Invasive to waterways |
| Ochna serrulata | Ochna | GBD | | Υ | Summer | Herb | Rapidly colonises and dominates |
| Olea europaea | African olive | GBD | | Υ | Winter | Manual/Herb/Fire | Invasive |
| Opuntia aurantiaca | Tiger pear | WoNS/MM | Υ | N | | Bio/Herb | Causes injury and displaces natives |
| Opuntia elata | Prickly pear | MM | Υ | Υ | | Bio/Herb | Causes injury and displaces natives |
| Opuntia monocantha | Smooth tree pear | WoNS/MM | Υ | Υ | | Bio/Herb | Causes injury and displaces natives |
| Opuntia stricta | Common pear | WoNS/MM | Υ | Υ | | Bio/Herb | Causes injury and displaces natives |
| Opuntia tomentosa | Velvet tree pear | WoNS/MM | Υ | Υ | | Bio/Herb | Causes injury and displaces natives |
| Orobanche spp. | Broomrapes | PM | Υ | N | | | |
| Paederia foetida | Skunk vine | RRM | Υ | N | | | |
| Parkinsonia aculeata | Parkinsonia | WoNS/C.O. | Υ | Υ | | Bio/Herb | |
| Parthenium hysterophorus | Parthenium weed | WoNS/PM | Υ | Υ | | | |
| Paspalum conjugatum | Buffalo grass | | | N | Summer | Herb | Invades and dominates disturbed areas |
| Paspalum dilatatum | Paspalum | | | Υ | Spring/Summer | Manual/Herb | Rapid coloniser/displaces native grasses |
| Paspalum quadrafarium | Tussock paspalum | GBD | | Υ | Spring-Autumn | Herb | Invasive coloniser displaces native vegetation |
| Paspalum urvillei | Vasey grass | | | | Spring-Summer | Manual/Herb | Invasive coloniser displaces native vegetation |
| Paspalum wettsteinii | Broad-leaved paspalum | | | Υ | Spring-Autumn | Manual/Herb/Fire | Rapid coloniser/reduces regeneration |
| Passiflora sp. | Passionfruit vine | | | N | | Manual/Herb | Secondary invader/smothers trees and vegetation |
| Passiflora suberosa | Corky passionfruit | GBD | | Υ | All year | Herb | Secondary invader/smothers trees and vegetation |
| Passiflora subpeltata | White passionflower | | | N | Spring & Summer | Manual/Herb | Secondary invader/smothers trees and vegetation |
| Pereskia aculeata | Leaf cactus | National alert/RRM | Υ | Υ | | | |
| Persicaria chinensis | Chinese knotweed | RRM | Υ | N | | | |
| Phoenix sp. | Palm/date palm | | | Υ | | Manual/Herb | Excludes natives/easily dispersed |

Byron Shire Council

| Phyllostachys sp. | Rhizomatous bamboo | GBD | | γ | | Herb | Rapidly colonises and dominates |
|-----------------------------|------------------------------|--------------------|---|--------|--------------------|----------------|--|
| Phytolacca octandra | Inkweed | GDD | | N | Spring-Summer | Manual/Herb | Poisonous/rapidly colonises and dominates |
| Pinus elliottii | Slash pine | | | Y | Spring Summer | Herb & Removal | Rapidly colonises and dominates |
| Pinus sp. | Pine | | | N N | | Manual/Herb | Rapidly colonises and dominates |
| Pistia stratiotes | Water lettuce | RRM | Υ | Y | | Manada, Tierb | napiary coords and dominates |
| Pithecoctenium crucigerum | Monkey's comb | RRM* | Y | N | | Herb | Aggressive woody climber/outcompetes & smothers natives |
| Prosopis glandulosa | Mesquite | WoNS/MM | Υ | Y | | Herb | riggressive woody climber/outcompetes a smothers hadres |
| Psidium cattleyanum | Cherry guava | GBD | | Y | Spring-Summer | Herb | Rapid coloniser/displaces natives |
| Pueraria lobata | Kudzu | RRM * | Υ | Y | Rhizomous | Herb | Rapidly smothers native vegetation |
| Pyracantha sp. | Firethorn | GBD | | Y | Timeomous | Herb | Displaces natives |
| Pyrostegia venusta | Orange trumpet vine | GDD | | N | Winter-Summer | Herb | Smothers native vegetation |
| Raphiolepis indica | Indian hawthorn | GBD | | N | Spring & Summer | Herb | Rapid coloniser/easily dispersed |
| Ricinus communis | Castor oil plant | GBD | | Y | November-March | Herb | Poisonous to humans and livestock |
| Rivina humilus | Coral berry | dbb | | N | All year | Manual/Herb | Rapid coloniser/displaces natives |
| Robinia pseudoacacia | Black locust | RRM | Υ | Y | All year | Mandal/TICID | napia colonisci/ aispiaces natives |
| Romulea rosea | Onion grass | MAN | · | V | August-Nov | Manual/Herb | Displaces native grasses |
| Rubus fruticosus agg. | Blackberry | WoNS/MM | Υ | Υ | Summer-Autumn | Herb/Fire | Forms thickets displacing native vegetation |
| Rubus niveus | White blackberry | RRM | Υ | N | Julillier-Autuilli | Herb/Tile | Torris trickets displacing flative vegetation |
| Saqittaria platyphylla | | WoNS/MM | Υ | N | | | |
| Salix cinerea | Sagittaria Wild pussy willow | WoNS/RRM/MM | Υ | | | | |
| | Wild pussy-willow | | | N Y | | | |
| Salix nigra | Black willow | WoNS/RRM/MM | Y | | Vanatativa | Dia // Jawk | Danis das associtos acceptante |
| Salvinia molesta | Salvinia | WoNS/MM | Υ | Y | Vegetative | Bio/Herb | Degrades aquatic ecosystems |
| Schefflera actinophylla | Umbrella tree | GBD | V | Y | Summer-Autumn | Herb | Displaces natives |
| Schinus terebinthifolius | Broad-leaf pepper tree | RRM * | Υ | Υ | All year | Manual/Herb | Poisonous to humans, hosts plant disease |
| Senecio glastifolius | Holly leaved senecio | National alert/GBD | V | Υ | C : A : | M 1/11 1 | D: |
| Senecio madagascariensis | Fireweed | WoNS/MM | Υ | Y | Spring-Autumn | Manual/Herb | Poisonous to livestock/invasive |
| Senna pendula var. glabrata | Senna | GBD | | Y | Spring | Herb | Rapidly colonises and displaces natives |
| Senna x floribunda | Senna or Cassia | GBD | | Y | Spring | Herb | Rapidly colonises and displaces natives |
| Setaria palmifolia | Palm grass | GBD | | N | Spring/Summer | Herb | Rapidly colonises and displaces natives |
| Setaria sphacelata | Setaria | | | N | All year | Herb/Fire | Prolific reproducer/outcompetes native vegetation |
| Sida rhombifolia | Paddy's lucerne | | | N | Spring-Summer | Herb | Rapidly colonises and displaces natives |
| Solanum capsicoides | Devil's apple | | | N | Spring-Summer | Herb | Rapidly colonises and displaces natives |
| Solanum chrysotrichum | Giant devils fig | RRM * | Υ | N | Spring | Herb | Rapidly colonises and displaces native vegetation |
| Solanum elaeagnifolium | Silver nightshade | WoNS/MM | Υ | Υ | Summer | | Prolific reproducer/outcompetes native vegetation |
| Solanum nigram | Black berry nightshade | | | N | Spring-Summer | Manual/Herb | Rapidly colonises and displaces native vegetation |
| Solanum mauritianum | Tobacco bush | GBD | | N | All year | Manual/Herb | Rapidly colonises and displaces native vegetation |
| Solanum pseudocapsicum | Jerusalem cherry | | | N | Spring-Autumn | Herb | Highly poisonous/rapidly colonises & displaces native vegetation |

| Solomum forum Deril's fig | | | | | | | | |
|--|---------------------------|------------------------|--------------------|---|---|-----------------|-------------|---|
| Selement Impelical social apple C.O. Y N Percental Herb Poolific regroducer/outcompetes native vegetation Singitum indepence Johnson grass. GIBD Y Percental Herb Rapidly colinios and notice regretation (GIBD) N All year Herb Rapidly colinios and notice make plants (GIBD) N All year Herb Rapidly colinios and notice make plants (GIBD) N All year Herb Rapidly colinios and notice make plants (GIBD) N All year Herb Rapidly colinios and notice make plants (GIBD) N All year Herb Rapidly colonises and notice make plants (GIBD) N All year Bidle (Herb Rapidly colonises and notice make plants (GIBD) N All year Bidle (Herb Rapidly colonises) displaces native grasses (GIBD) N All year Bidle (Herb Rapidly colonises) displaces native grasses (GIBD) N All year Bidle (GIBD) N RAPIDLE (GIBD) N R | Solanum seaforthianum | Climbing nightshade | GBD | | Υ | Spring-Autumn | Manual/Herb | Rapidly colonises and smothers vegetation |
| Serghum halepease Songhum songhum songhum halepease Songhum halepease Songhum halepease Songhum songhum songhum halepease Songhum halepease Songhum halepease Songhum halepease Songhum songhum songhum halepease Songhum halepease Songhum halepease Songhum halepease Songhum songhum songhum halepease Songhum halepease Songhum halepease Songhum halepease Songhum songhum songhum halepease Songhum halepease Songhum halepease Songhum songhum songhum halepease Songhum halepease Songhum halepease Songhum halepease Songhum songhum songhum halepease Songhum halepease Songhum halepease Songhum so | Solanum torvum | Devil's fig | | | N | All year | Herb | Rapidly colonises and displaces native vegetation |
| Spingaper dakioy | Solanum viarum | Tropical soda apple | C.O. | Υ | N | Winter | Herb | Prolific reproducer/outcompetes native vegetation |
| Sportholes companulate Sportholes contained Sportholes companulate Sportholes contained Sportholes parametel Sportholes par | Sorghum halepense | Johnson grass | GBD | | Υ | Perennial | Herb | Rapidly colonises and outcompetes native vegetation |
| Sporobolus fertilis Giant paramatta grass GBO Y All year Bio/Herb Rapid coloniser/displaces native grasses Sporobolus prandersis Giant rats tail grass Y Spring-Autumn Manual/Herb Rapid coloniser/displaces native grasses Sporobolus prandersis Giant rats tail grass RRM Y N | Sphagneticola trilobata | Singapore daisy | GBD | | N | All year | Herb | Rapidly colonises and smothers native plants |
| Sponebolus natalenisis Glant rats tail grass RBM Y Spring-Autrum Manual/Herb Rapid coloniser/displaces native grasses Sponebolus pryamidolis Glant rats tail grass RBM Y N Image: Performance of the process of th | Spathodea companulata | African tulip tree | | | N | All year | Herb | Easily dispersed |
| Sportschulps Sportschulps Sportschulps Sportschulps Sportschulps Sportschulps Sportschulps Sportschulps Sportschulps Stendschulps Sten | Sporobolus fertilis | Giant parramatta grass | GBD | | Υ | All year | Bio/Herb | Rapid coloniser/displaces native grasses |
| Senotophrum seundatum Buffalo grass Y Summer Herb Rapid colonise/displaces native grasses | Sporobolus natalensis | Giant rats tail grass | | | Υ | Spring-Autumn | Manual/Herb | Rapid coloniser/displaces native grasses |
| Stratiotes aloides Water solider Water solid | Sporobolus pyramidalis | Giants rats tail grass | RRM | Υ | N | | | |
| Strigas p. Witchweeds PM Y N Spring Manual/Herb Prolific reproducer/outcompetes native vegetation Syngonium podophyllum Syngonium podophyllum Syngonium podophyllum N All year Herb Smothers native vegetation Iobebulo chrysoricho Golden trumpet tree Y Autumn & Spring Manual/Herb Highly invasive Tomatic aphyllo Altel pine WoNS/MM Y Y Aptumn & Spring Manual/Herb Highly invasive alters boldversity/reduces water Tecona stans Nellow bells RM Y Y Spring Method Prolific reproducuer/outcompetes native vegetation Thunbergia grandiflora Black-eyed Susan vine Y All year Method Smothers native vegetation Thunbergia grandiflora Black seyd Susan vine Y Y All year Herb Vigorous climber/smothers native vegetation Thunbergia grandiflora Black seyd Susan vine Y Y All year Herb Outcompetes native vegetation Thunbergia grandiflora Black seyd Susan vine Y Y | Stenotaphrum secundatum | Buffalo grass | | | Υ | Summer | Herb | Rapid coloniser/displaces native grasses |
| Synganism Goos palm GBD N Spring Manual/Herb Prollfic reproducuer/outcompetes native vegetation | Stratiotes aloides | Water solider | PM | Υ | N | | | |
| Syngonium podophyllum Syngonium Syng | Striga sp. | Witchweeds | PM | Υ | N | | | |
| Tabebula (nysotricha Golden trumpet tree Y Autumn & Spring Manual/Herb Highly invasive Tamatix aphylla Athel pine WoNS/MM Y Y Autumn & Spring Manual/Herb Highly invasive Herb Prolific reproducer/outcompetes native vegetation Thunbergia grandiflora Black-eyed Susan vine Thunbergia grandiflora Blue sky flower GBD N Spring-Summer Herb Wigorous climber/smothers native vegetation Thunbergia grandiflora Blue sky flower GBD N Spring-Summer Herb Wigorous climber/smothers native vegetation Thunbergia grandiflora Japanese sunflower GBD N All year Herb Outcompetes and smothers native vegetation Troduckachina fluminensis Wandering jew GBD N Spring-Summer Manual/Herb Highly toxic placety, reduces water Workersifolia Japanese sunflower GBD N Spring-Summer Manual/Herb Highly toxic placety, reduces water Workersifolia Japanese sunflower GBD N Spring-Summer Manual/Herb Uutcompetes and smothers native vegetation Troduckachina interinensis Wandering jew GBD N All year Herb Outcompetes and smothers native vegetation Troduckachina zebrina Striped trad N All year Herb Outcompetes and smothers native vegetation Uutcompetes and smothers native vegetation Troduckachina zebrina Striped trad N All year Herb Outcompetes and smothers native vegetation Troduckachina zebrina N All year Herb Outcompetes and smothers native vegetation Troduckachina zebrina Troduckachina zebrina N All year Herb Aggressive coloniser/displaces natives Uurchachina matica Wandelia karroo Wachelia nativa Varchelia | Syagrus romanzoffiana | Cocos palm | GBD | | N | Spring | Manual/Herb | Prolific reproducuer/outcompetes native vegetation |
| Tamarix ophyfila Athel pine WoNS/MM Y Y Autumn & Spring Manual/Herb Highly invasive/alters biodiversity/reduces water Tecoma stans Yellow bells RRM* Y Y Spring Herb Prolific reproducuer/outcompetes native vegetation Thunbergia grandfilora Blue sky flower GBD N Spring-Summer Herb Vigorous climber/smothers native vegetation Thunbergia grandfilora Blue sky flower GBD N N Spring-Summer Herb Vigorous climber/smothers native vegetation Tithonia diversifolia Japanese sunflower GBD N All year Herb Outcompetes natives Tithonia diversifolia Japanese sunflower GBD N All year Herb Outcompetes natives Titodecantia Guninensis Wandering jew GBD N Spring-Summer Manual/Herb Highly toxic/allerys causing Tradescantia zebrina Striped trad Y Spring-Jutumn Herb Outcompetes and smothers native vegetation Titadescantia zebrina Chinese tallow tree RRM* | Syngonium podophyllum | Syngonium | | | N | All year | Herb | Smothers native vegetation/parasitic |
| Tecoma staris Yellow bells RRM* Y Y Spring Herb Prolific reproducuer/outcompetes native vegetation Thunbergia lalta Black-eyed Susan vine Y All year Manual/Herb Smothers native vegetation Thunbergia grandiflora Blue sky flower GBD N Spring-Summer Herb Vigorous climber/smothers native vegetation Tibhonia diversifolia Japanese sunflower GBD Y N All year Herb Outcompetes native vegetation Tioxicodendron succedaneum Rhus tree GBD Y Spring-Summer Manual/Herb Highly toxic/allergy causing Tiodescantia Eluminensis Wanderingjew GBD Y Spring-Summer Manual/Herb Outcompetes and smothers native vegetation Tiodas subifera Striped trad N All year Herb Outcompetes and smothers native vegetation Tirades subifera Chinese tallow tree RRM* Y N All year Herb Aggressive coloniser/displaces native Urena lobata Congo jute Y Y Y A | Tabebuia chrysotricha | Golden trumpet tree | | | Υ | | Manual/Herb | Highly invasive |
| Thunbergia alata Black-eyed Susan vine GBD N Spring-Summer Herb Vigorous climber/smothers native vegetation Thunbergia grandiflora Blue sky flower GBD N Spring-Summer Herb Vigorous climber/smothers native vegetation Tipuda tipu Bosewood National alert/GBD N All year Herb Outcompetes natives Tithonia diversifolia Japanese sunflower GBD N All year Herb Outcompetes natives Trackscandron succedaneum Rhus tree GBD N Spring-Summer Manual/Herb Highly toxic/allergy causing Trackscantia rebrina Striped trad GBD Y Spring-Summer Herb Outcompetes and smothers native vegetation Trackscantia zebrina Striped trad N All year Herb Outcompetes and smothers native vegetation Trackscantia zebrina Chinese tallow tree RRM* Y N N IN Part Herb Outcompetes and smothers native vegetation Track seaffera Chinese tallow tree RRM* Y N N IN Part Herb Outcompetes and smothers native vegetation Track seaffera Chinese tallow tree RRM* Y N N IN Part Herb Outcompetes and smothers native vegetation Track seaffera Chinese tallow tree RRM* Y N N IN Part Herb Aggressive coloniser/displaces natives Ulock europoeus Gorse Wonds/RRM Y Y N IN All year Herb Aggressive coloniser/displaces natives Ulock nutica Para grass Y All year Manual/Herb Rapidly colonises and chokes waterways Vachellia nilotica Prickly acada Wonds/PM Y Y N IN All year Manual/Herb Outcompetes and smothers native vegetation Vachellia nilotica Prickly acada Wonds/PM Y Y N IN Amanual/Herb Forms monoculture sexcluding native vegetation Watsonia meriana Watsonia Y N/A Manual/Herb Forms dense stands Xanthium ccidentale Noogoora burr GBD N Summer-Autumn Herb Form dense stands Xanthium strumarium Rough cokleburr Y Summer/Autumn Herb Poisonous to stock Xanthium strumarium Rough cokleburr Y Summer/Autumn Herb Poisonous to stock | Tamarix aphylla | Athel pine | WoNS/MM | Υ | Υ | Autumn & Spring | Manual/Herb | Highly invasive/alters biodiversity/reduces water |
| Thunbergia grandiflora Blue sky flower GBD N Spring-Summer Herb Vigorous climber/smothers native vegetation Tipuna tipu Rosewood National alert/GBD N All year Herb Outcompetes natives Toxicodendron succedaneum Rhus tree GBD N Spring-Summer Manual/Herb Highly toxicallergy causing Tradescantia fluminersis Wandering jew GBD V Spring-Autumn Herb Outcompetes and smothers native vegetation Tradescantia zebrina Tradescantia fluminersis Water caltrop PM N N N N N N N N N N N N N N N N N N | Tecoma stans | Yellow bells | RRM* | Υ | Υ | Spring | Herb | Prolific reproducuer/outcompetes native vegetation |
| Tipuana tiju Rosewod National alert/GBD Y I | Thunbergia alata | Black-eyed Susan vine | | | Υ | All year | Manual/Herb | Smothers native vegetation |
| Tithonia diversifolia Japanese sunflower GBD N All year Herb Outcompetes natives Toxicodendron succedaneum Rhus tree GBD N Spring-Summer Manual/Herb Highly toxic/allergy causing Tradescantia fluminensis Wandering jew GBD Y Spring-Autumn Herb Outcompetes and smothers native vegetation Tradas pap. Water caltrop PM Y N All year Herb Outcompetes and smothers native vegetation Tradacs sebifera Chinese tallow tree RRM* Y N All year Herb Outcompetes and smothers native vegetation Ulex europaeus Gose WoNS/RRM Y Y Image: Composition of the properties of the properties and smothers native vegetation Urochloa mutica Congo jute RM Y Y All year Herb Aggressive coloniser/displaces natives Vachelika rino Karroo thorn National alert/PM Y Y Y Image: Composition of the properties and smothers native vegetation Vachellia nilotica Prickly acacia Mons/Pm | Thunbergia grandiflora | Blue sky flower | GBD | | N | Spring-Summer | Herb | Vigorous climber/smothers native vegetation |
| Toxicodendron succedaneum Rhus tree GBD N Spring-Summer Manual/Herb Highly toxic/allergy causing Tradescantia fluminensis Wandering jew GBD Y Spring-Autumn Herb Outcompetes and smothers native vegetation Tradescantia zebrina Striped trad N All year Herb Outcompetes and smothers native vegetation Traga sp. Water caltrop PM Y N IN I | Tipuana tipu | Rosewood | National alert/GBD | | Υ | | | |
| Tradescantia fluminensis Wandering jew GBD Y Spring-Autumn Herb Outcompetes and smothers native vegetation Tradescantia zebrina Striped trad N All year Herb Outcompetes and smothers native vegetation Trada sp. Water caltrop PM Y N All year Herb Outcompetes and smothers native vegetation Triadica sebifera Chinese tallow tree RRM* Y Y Least | Tithonia diversifolia | Japanese sunflower | GBD | | N | All year | Herb | Outcompetes natives |
| Tradescantia zebrina Striped trad N All year Herb Outcompetes and smothers native vegetation Trapa sp. Water caltrop PM Y N All year Herb Outcompetes and smothers native vegetation Triadica sebifera Chinese tallow tree RRM* Y Y Learner Learner </td <td>Toxicodendron succedaneum</td> <td>Rhus tree</td> <td>GBD</td> <td></td> <td>N</td> <td>Spring-Summer</td> <td>Manual/Herb</td> <td>Highly toxic/allergy causing</td> | Toxicodendron succedaneum | Rhus tree | GBD | | N | Spring-Summer | Manual/Herb | Highly toxic/allergy causing |
| Trapa sp.Water caltropPMYNIncluded a control of the control of th | Tradescantia fluminensis | Wandering jew | GBD | | Υ | Spring-Autumn | Herb | Outcompetes and smothers native vegetation |
| Triadica sebifera Chinese tallow tree RRM* Y Y Y Herb Aggressive coloniser/displaces natives Uvena lobata Urochloa mutica Para grass Vachellia karroo National alert/PM Vachellia nilotica Prickly acacia Prickly acacia Wons/PM Vinca major Blue periwinkle GBD Y Spring-Summer N/N/A Manual/Herb Outcompetes and smothers native vegetation Watsonia meriana Watsonia Ranthium occidentale Noogoora burr GBD Y Summer Summer Herb Poisonous to stock Xanthium strumarium Rough cockleburr Y Summer/Autumn Herb Readily dispersed | Tradescantia zebrina | Striped trad | | | N | All year | Herb | Outcompetes and smothers native vegetation |
| Use europaeusGorseWoNS/RRMYYIndex< | <i>Trapa</i> sp. | Water caltrop | PM | Υ | N | | | |
| Urena lobataCongo juteNAll yearHerbAggressive coloniser/displaces nativesUrochloa muticaPara grassYAll yearManual/HerbRapidly colonises and chokes waterwaysVachellia karrooKarroo thornNational alert/PMYYIIVachellia niloticaPrickly acaciaWONS/PMYYIIVinca majorBlue periwinkleGBDYSpring-SummerManual/HerbOutcompetes and smothers native vegetationWatsonia merianaWatsoniaYN/AManual/HerbForms monocultures excluding native vegetationXanthium occidentaleNoogoora burrGBDNSummer-AutumnHerbForm dense standsXanthium spinosumBathurst burrGBDYSummerHerbPoisonous to stockXanthium strumariumRough cockleburrYSummer/AutumnHerbReadily dispersed | Triadica sebifera | Chinese tallow tree | RRM * | | Υ | | | |
| Urochloa muticaPara grassYAll yearManual/HerbRapidly colonises and chokes waterwaysVachellia karrooKarroo thornNational alert/PMYYYCVachellia niloticaPrickly acaciaWoNS/PMYYYCCVinca majorBlue periwinkleGBDYSpring-SummerManual/HerbOutcompetes and smothers native vegetationWatsonia merianaWatsoniaYN/AManual/HerbForms monocultures excluding native vegetationXanthium occidentaleNoogoora burrGBDNSummer-AutumnHerbForm dense standsXanthium spinosumBathurst burrGBDYSummerHerbPoisonous to stockXanthium strumariumRough cockleburrYSummer/AutumnHerbReadily dispersed | Ulex europaeus | Gorse | WoNS/RRM | Υ | Υ | | | |
| Vachellia karrooKarroo thornNational alert/PMYYYVachellia niloticaPrickly acaciaWoNS/PMYYYVinca majorBlue periwinkleGBDYSpring-SummerManual/HerbOutcompetes and smothers native vegetationWatsonia merianaWatsoniaYN/AManual/HerbForms monocultures excluding native vegetationXanthium occidentaleNoogoora burrGBDNSummer-AutumnHerbForm dense standsXanthium spinosumBathurst burrGBDYSummerHerbPoisonous to stockXanthium strumariumRough cockleburrYSummer/AutumnHerbReadily dispersed | Urena lobata | Congo jute | | | N | All year | Herb | Aggressive coloniser/displaces natives |
| Vachellia niloticaPrickly acaciaWoNS/PMYYManual/HerbOutcompetes and smothers native vegetationVinca majorBlue periwinkleGBDYSpring-SummerManual/HerbOutcompetes and smothers native vegetationWatsonia merianaWatsoniaYN/AManual/HerbForms monocultures excluding native vegetationXanthium occidentaleNoogoora burrGBDNSummer-AutumnHerbForm dense standsXanthium spinosumBathurst burrGBDYSummerHerbPoisonous to stockXanthium strumariumRough cockleburrYSummer/AutumnHerbReadily dispersed | Urochloa mutica | Para grass | | | Υ | All year | Manual/Herb | Rapidly colonises and chokes waterways |
| Vinca majorBlue periwinkleGBDYSpring-SummerManual/HerbOutcompetes and smothers native vegetationWatsonia merianaWatsoniaYN/AManual/HerbForms monocultures excluding native vegetationXanthium occidentaleNoogoora burrGBDNSummer-AutumnHerbForm dense standsXanthium spinosumBathurst burrGBDYSummerHerbPoisonous to stockXanthium strumariumRough cockleburrYSummer/AutumnHerbReadily dispersed | Vachellia karroo | Karroo thorn | National alert/PM | Υ | Υ | | | |
| Watsonia merianaWatsoniaYN/AManual/HerbForms monocultures excluding native vegetationXanthium occidentaleNoogoora burrGBDNSummer-AutumnHerbForm dense standsXanthium spinosumBathurst burrGBDYSummerHerbPoisonous to stockXanthium strumariumRough cockleburrYSummer/AutumnHerbReadily dispersed | Vachellia nilotica | Prickly acacia | WoNS/PM | Υ | Υ | | | |
| Watsonia merianaWatsoniaYN/AManual/HerbForms monocultures excluding native vegetationXanthium occidentaleNoogoora burrGBDNSummer-AutumnHerbForm dense standsXanthium spinosumBathurst burrGBDYSummerHerbPoisonous to stockXanthium strumariumRough cockleburrYSummer/AutumnHerbReadily dispersed | Vinca major | Blue periwinkle | GBD | | Υ | Spring-Summer | Manual/Herb | Outcompetes and smothers native vegetation |
| Xanthium spinosumBathurst burrGBDYSummerHerbPoisonous to stockXanthium strumariumRough cockleburrYSummer/AutumnHerbReadily dispersed | | Watsonia | | | Υ | N/A | Manual/Herb | Forms monocultures excluding native vegetation |
| Xanthium strumarium Rough cockleburr Y Summer/Autumn Herb Readily dispersed | Xanthium occidentale | Noogoora burr | GBD | | N | Summer-Autumn | Herb | Form dense stands |
| | Xanthium spinosum | Bathurst burr | GBD | | Υ | Summer | Herb | Poisonous to stock |
| Yucca aloifolia Yucca N Herb Toxic to humans | Xanthium strumarium | Rough cockleburr | | | Υ | Summer/Autumn | Herb | Readily dispersed |
| | Yucca aloifolia | Yucca | | | N | | Herb | Toxic to humans |

42 Byron Shire Council

| Abbreviation | Meaning | Action |
|-----------------------|---|--|
| GBD | Genaral Biosecurity Duty | Prevent, eliminate and minimise |
| MM | Mandatory Measure | Must not be imported or sold in NSW |
| RRM | Regional Recommended Measure | Notify, mitigate, eradicate and keep land free of the plant. |
| RRM* | Regional Recommended Measure - Core infestation | Reduce impacts on priority assets |
| PM | Prohibited Matter | An offence to have dealings/must report to DPI |
| Bio Zone | Biosecurity Zone | Notify, eradicate, destroy and suppress |
| C.O. | Biosecurity Control Order | Ministerial order to eradicate and destroy and not be moved |
| Nat alert | National Alert | 28 environmental weeds that are in early stages of establishment that have potential to become a significant threat. |
| WoNS | Weed of National Significance | 32 weeds regarded as the worst weeds in Australia due to invasiveness, potential for spread, and economic and envronmental impacts |
| HT | High threat to Biodiversity | Durrough et al. (2018) Invasive, persistent alien plants with the potential to outcompete native species, modify key ecosystem processes and are difficult to control. |
| Shire specific threat | Ref TSC/Brisbane | Environmental weed |

| Biosecurity Act Tool | Intended Outcome |
|---|---|
| Prohibited Matter: For declaration and management of significant weeds not present in NSW, or part of NSW. | Weeds prevented from entering the state |
| Control Order : For managing weeds under approved eradication programs. Control Orders last for five years, but can be renewed for longer-term eradication programs. | Weeds eradicated |
| Biosecurity Zone: For weeds subject to ongoing strategic management in a defined area of the state. A Biosecurity Zone specifies the measures that must be taken in the defined area to manage the weed. | Weeds contained |
| General Biosecurity Duty (GBD): For managing the spread of all weeds that present a biosecurity risk. Any person dealing with biosecurity matter must take measures to prevent, eliminate or minimise the biosecurity risk (as far as is reasonably practicable). The GBD applies equally to a carrier of biosecurity matter and to any person who knows or ought to know of the biosecurity risks associated with the activity. | Spread and/or impact of all weeds that pose a biosecurity risk is managed. The GBD is in addition to any requirements included in a control order, biosecurity zone or other instrument made under the Biosecurity Act. |