

| Works Package | Location | Description | Priority | Works in PAMP? | Estimated Cost |
|---------------|----------------|---|----------|-------------------|----------------|
| MU001 | Mullumbimby | Construct 95m of new off-road cycle path (one-way) on southern side of Argyle Street between multi use corridor and Station Street. Upgrade 105m of existing footpath to shared path on northern side of Argyle Street between Prince Street and Station Street and 40m on Burringbar Street between River Terrace and Gordon Street. Construct new crossings on western and southern legs and upgrade upgrade existing crossing on eastern leg of Burringbar Street/Station Street intersection. Construct new crossing on western and southern leg and upgrade existing crossing on northern and eastern leg of Burringbar Street/Stuart Street intersection. Construct new crossing on northern leg and upgrade existing crossings on eastern, southern and western leg of Burringbar Street/Dalley Street intersection. Construct new crossing on northern leg of Burringbar Street/Gordon Street intersection | A | Partial | \$328,900 |
| MU002 | Mullumbimby | Construct 190m of mixed traffic (cycle street) on Gordon Street between Burringbar Street and south of Mill Street | А | No | \$171,000 |
| MU003 | Mullumbimby | Construct 610m on western side and 595m on eastern side of new on-road separated cycle path (one- way) of Dalley Street between Burringbar Street and Mill Street | А | No | \$375,900 |
| MU004 | Mullumbimby | Construct 610m of new on-road separated cycle path (one-way) on western side and 610m of new on- road separated cycle path (one-way) on eastern side of Stuart Street between Burringbar Street and Mill Street. Construct new crossing on Stuart Street between Tincogan Street and Burringbar Street | A | No | \$380,400 |
| MU005 | Mullumbimby | Construct 475m of new off-road separated cycle path (two-way) on southern side of Tincogan Street between Brunswick Terrace and Station Street. Construct new crossing on western leg of Tincogan Street/Station Street intersection. Construct new crossings on all legs of Tincogan Street/Stuart Street intersection. Construct new crossings on northern, southern and western legs and upgrade existing crossing on eastern leg of Tincogan Street/Dalley Street intersection. Construct new crossings on northern, eastern and southern legs and upgrade existing crossing on western leg of Tincogan Street/Gordon Street intersection. Construct new crossings on northern and western leg of Tincogan Street/Brunswick Terrace intersection | A | No | \$505,800 |
| MU006 | Mullumbimby | Construct 225m of new on-road separated cycle path (one-way) on western side of Dalley Street between Burringbar Street and Whian Street. Construct 235m of new on-road separated cycle path (one-way) on eastern side of Dalley Street between Burringbar Street and Whian Street. Construct new crossing on Dalley Street between Burringbar Street and Whian Street | A | No | \$156,600 |
| MU007 | Mullumbimby | Construct 330m of new on-road separated cycle path (one-way) on western side and 345m of new on- road separated cycle path (one-way) on eastern side of Stuart Street between Burringbar Street and Fern Street. Construct new crossing on Stuart Street between Burringbar Street and Whian Street. Construct new crossing on western leg of Stuart Street/Whian Street intersection and eastern leg of Stuart Street/Fern Street intersection | A | No | \$262,200 |
| MU008 | Mullumbimby | Amend 765m of existing shared path on western side of Jubilee Avenue/Dalley Street from Whian Street to Azalea Street to off-road separated cycle path (two-way). Construct new crossings on the northern and eastern legs of the Dalley Street/Whian Street and the eastern leg of the Azalea Street/Left Bank Road intersection | A | No | \$376,800 |
| MU011 | Mullumbimby | Construct 305m of shared path on the southern side of Fern Street between Jubilee Avenue and Station Street | A | Yes | \$183,600 |
| BB001 | Byron Bay West | Construct 1,540m of new shared path on southern side of Ewingsdale Road between Cavanbah Centre and Sunrise Boulevard. Construct 85m of new shared path at the Ewingsdale Road/Sunrise Boulevard intersection. Upgrade crossing across Ewingsdale Road near Cavanbah Centre. Construct new crossings on northern and southern legs of Ewingsdale Road/Bayshore Drive intersection, across Banksia Drive and Sunrise Boulevard. Construct new crossing | A | Partial | \$1,185,600 |
| BB002 | Byron Bay West | Construct 365m of new shared path on the eastern side of Bayshore Drive between Grevillea Street and Centennial Circuit (north). Upgrade 110m of existing footpath to shared path on the eastern side of Bayshore Drive between | А | Partial | \$362,400 |
| BB064 | Byron Bay West | Construct 500m of new shared path through the diagonal easement between Banksia Drive and the intersection of Bayshore Drive and Banksia Drive | А | Yes | \$289,200 |



| BB067 | Byron Bay West | Construct 250m of shared path on southern side of Ewingsdale Road between Byron Central Hospital and William Flick Lane. Construct new crossing on southern side of Ewingsdale Road across William Flick Lane and Byron Central Hospital access road | А | Partial | \$211,200 |
|-------|-------------------|---|---|---------|-----------|
| BB003 | Byron Bay Central | Construct 880m of new shared path east from Kendall Street and 15m along beach foreshore. Upgrade 145m of existing footpath to shared path along beach foreshore | A | Yes | \$606,700 |
| BB004 | Byron Bay Central | Construct 120m of mixed traffic (shared zone) on Jonson Street between Lawson Street and Bay Street | A | Yes | \$242,000 |
| BB005 | Byron Bay Central | Construct 370m of new on-road separated cycle path (one-way) on western side and 375m of new on- road separated cycle path (one-way) on eastern side of Fletcher Street between Bay Street and Marvell Street. Construct new crossings on the eastern, southern and western legs of the Bay Street/Fletcher Street intersection. Construct new crossings on each leg of the Byron Street/Fletcher Street intersection. Upgrade the existing crossings on the | A | No | \$438,900 |
| BB006 | Byron Bay Central | Construct 135m of new shared path on eastern side of Middleton Street from beach foreshore to Lawson Street | A | Yes | \$80,400 |
| BB007 | Byron Bay Central | Construct 660m of new on-road separated cycle path (one-way) on northern side and 555m of new on- road separated cycle path (one-way) on southern side of Lawson Street between Shirley Street and Gilmore Crescent. Construct new crossings across the northern and southern legs of the Middleton Street/Lawson Street intersection | A | No | \$424,200 |
| BB008 | Byron Bay Central | Construct 270m of new on-road separated cycle path (one-way) on northern side and 255m of new on- road separated cycle path (one-way) on southern side of Byron Street between Jonson Street and Middleton Street | A | No | \$158,100 |
| BB009 | Byron Bay Central | Construct 175m of new on-road separated cycle path (one-way) on northern side and 185m of new on- road separated cycle path (one-way) on southern side of Marvell Street between Jonson Street and Middleton Street. | А | No | \$136,500 |
| BB010 | Byron Bay Central | Construct a new crossing on the wortern log of the Manuell Street /Middleton Street intersection Construct 1,055m of new on-road separated cycle path (one-way) on western side and 990m of new on- road separated cycle path (one-way) on eastern side of Jonson Street/Browning Street between Lawson Street and Tennyson Street. Construct new crossings on the eastern and southern leg of the Kingsley Street/Jonson Street | A | No | \$687,300 |
| BB011 | Byron Bay Central | Upgrade 15m of existing footpath to shared path at the Browning Street/Bangalow Road intersection. Upgrade 65m of existing footpath to shared path on western side of Tennyson Street from Browning Street to Ruskin Lane and 40m of existing footpath to shared path on eastern side of Tennyson Street from Ruskin Street to Kingsley Lane. Construct | A | Partial | \$630,100 |
| BB073 | Byron Bay Central | Construct 235m of new shared path on northern side of Lighthouse Road between Brooke Drive and a new crossing. | А | Partial | \$100,200 |
| BB074 | Byron Bay Central | Construct new crossing on northern, southern and western leg of Middleton Street/Byron Street intersection | A | No | \$90,000 |
| BB012 | Byron Bay South | Construct 1,000m of new on-road separated cycle path (one-way) on western side of Bangalow Road/Broken Head Road between crossing north of St Finbarr's Catholic Primary School and Byron Holiday Park. Construct 650m of new on-road separated cycle path (one-way) on eastern side of Bangalow Road/Broken Head Road between Byron | А | No | \$412,500 |
| BB013 | Byron Bay South | Construct 1,250m of new on-road separated cycle path (one-way) on western side and 1,135m of new on-road separated cycle path (one-way) on eastern side of Bangalow Road between Browning Street and Mahogany Drive. | A | Partial | \$762,800 |
| BB015 | Byron Bay South | Upgrade 375m of existing footpath to shared path and construct 25m of new shared path on northern side of Old Bangalow Road/Cemetery Road from Lilli Pilli Drive to existing path near multi use corridor | A | Yes | \$188,000 |
| SP001 | Suffolk Park | Construct 60m of new shared path on western side of Broken Head Road south of existing shared path which connects to Redgum Place. Construct new crossing across Broken Head Road outside The Byron at Byron resort. Construct 300m of new shared path on eastern side of Broken Head Road between new crossing at The Byron at Byron and Beech Drive (north) intersection. Upgrade 115m of existing footpath to shared footpath on eastern side of Broken Head Road/Beech Drive (north) intersection | A | Partial | \$288,900 |




| SP002 | Suffolk Park | Construct 40m of new shared path on eastern side of Broken Head Road/Beech Drive (south) intersection connecting to existing shared path. Upgrade 35m of existing footpath to shared path on eastern side of Broken Head Road north of existing shared path. Construct 350m of new shared path on eastern side of Broken Head Road south from Beech Drive (north) intersection | A | Yes | \$252,500 |
|-------|--------------------|--|---|---------|--------------|
| BA001 | Bangalow | Upgrade 380m of existing footpath to shared path on northern side of Byron Street between Byron Creek and Station Street. Construct 100m of mixed traffic (shared zone) on Station Lane north from Byron Street. Construct new | А | Partial | \$460,000 |
| BA003 | Bangalow | Construct new crossings on eastern and southern legs and upgrade existing crossing on the western leg of the Byron Street/Station Street intersection | A | No | \$45,000 |
| BA004 | Bangalow | Construct 370m of new shared path on southern side of Raftons Road from multi use corridor access to Rifle Range Road | А | Yes | \$220,800 |
| BA005 | Bangalow | Construct 320m of new shared path on southern side of Deacon Street between Station Street and Ashton Street | A | Yes | \$190,200 |
| OS001 | Ocean Shores et al | Construct 620m of new shared path between housing, park and Bindaree Way between Orana Road and Rajah Road | A | Yes | \$371,400 |
| OS002 | Ocean Shores et al | Construct 475m of new shared path (including bridge) on eastern side of Kolora Way/northern side of New Brighton Road between Larelar Court and Redgate Road. Upgrade 330m of existing footpath to shared path on eastern side of | А | Yes | \$1,374,800 |
| OS003 | Ocean Shores et al | Construct 380m of new shared path on eastern side of Rangal Road/Beach Avenue between Rangal Road and Redgate Road. Construct new crossing on northern, eastern and southern legs of Beach Avenue/Helen Street | А | Partial | \$289,200 |
| BH001 | Brunswick Heads | Construct 320m of new off-road cycle path (one-way) on western side and 340m of new off-road cycle path (one- way) on eastern side of Park Street between Tweed Street and Mullumbimbi Street. Construct 240m of new on-road separated cycle path (one-way) on western side of Park Street between Mullumbimbi Street and Booyun Street and 120m of new on-road separated cycle path (one-way) on eastern side of Park Street between Mullumbimbi Street and Fingal Street. Upgrade existing crossings on the eastern and western legs of the Mullumbimbi Street/Park Street and Fingal Street/Park Street intersection | A | No | \$432,000 |
| BH002 | Brunswick Heads | Construct 390m of new on-road separated cycle path (one-way) on northern side and 400m of new on- road separated cycle path (one-way) on southern side of Mullumbimbi Street between Tweed Street and Brunswick Terrace. Construct new crossing on northern and upgrade existing crossing on southern leg of Park Street/Mullumbimbi Street intersection | A | No | \$266,400 |
| BH003 | Brunswick Heads | Construct 400m of new on-road separated cycle path (one-way) on northern side and 400m of new on- road separated cycle path (one-way) on southern side of Fingal Street between Tweed Street and Brunswick Terrace. Construct new crossings on northern and southern legs of Park Street/Fingal Street intersection | А | No | \$270,300 |
| IT001 | Inter-town | Construct 53.2km of new shared path along multi use corridor in Byron Shire | А | Yes | \$15,974,400 |
| IT006 | Inter-town | Construct 2.7km of new on-road cycle lanes on northern side of Mullumbimby Road between Manns Road and Gulgan Road and 3.0km of new on-road cycle lanes on southern side of Mullumbimby Road between proposed on- | A | No | \$2,358,000 |
| IT009 | Inter-town | Construct 260m of shared path (including bridge across Pacific Motorway) on Gulgan Road south of Eucalyptus Lane as part of the Mullumbimby to Brunswick Heads connection | А | Yes | \$26,200,000 |
| MU012 | Mullumbimby | Construct 565m of new off-road cycle path (one-way) on eastern side of Jubilee Avenue/Dalley Street between Whian Street and existing crossing outside Mullumbimby High School. Construct new crossings on the eastern side of Jubilee | В | No | \$285,200 |
| MU013 | Mullumbimby | Construct 185m of new shared path on eastern side of Stuart Street between Fern Street and end of Stuart Street (south) | В | Yes | \$111,600 |
| MU015 | Mullumbimby | Construct 335m of new on-road separated cycle path (one-way) on both sides of Station Street between Burringbar Street and Fern Street | В | No | \$203,700 |
| MU016 | Mullumbimby | Construct new shared path links to the multi use corridor at Fern Street, Ann Street, Poinciana Street and Mill Street | В | Partial | \$153,600 |
| MU017 | Mullumbimby | Upgrade 85m of existing footpath to shared path on eastern side of Morrison Avenue between Crown Street and Argyle Street. Construct new crossing on eastern leg of Morrison Avenue/Crown Street intersection | В | Partial | \$57,500 |
| MU018 | Mullumbimby | Construct 35m of new shared path on northern side of Argyle Street east of Prince Street. Upgrade 50m of existing footpath to shared path on northern side of Argyle Street west of Morrison Avenue. Upgrade 30m of existing | В | Partial | \$367,800 |
| | | | | | |



| MU019 | Mullumbimby | Construct 805m of new on-road separated cycle path (one-way) on southern side of Argyle Street between multi use | В | No | \$241,800 |
|-------|-------------------|---|---|---------|-------------|
| MU020 | Mullumbimby | corridor and James Street Upgrade 40m of existing shared path on southern side of Main Arm Road east of Palm Avenue. | В | Partial | \$148,200 |
| MU021 | Mullumbimby | Construct 85m of new shared path on southern side of Main Arm Road east of Chinbible Avenue. Construct new Construct 290m of new shared path on eastern side of Tuckeroo Avenue between Left Bank Road and Hottentot Crescent. Construct new crossing on eastern leg of Tuckeroo Avenue/Hottentot Crescent intersection | В | Partial | \$187,800 |
| MU022 | Mullumbimby | Construct 445m of new shared path on northern side of Argyle Street west from Manns Road. Construct new crossing on northern leg of Manns Road/Argyle Street intersection | В | Partial | \$297,600 |
| MU035 | Mullumbimby | Construct 2,785m of new shared path on southern side of Left Bank Road between Tuckeroo Avenue and Mullumbimby Steiner School. Construct new crossing on eastern leg of Tuckeroo Avenue/Left Bank Road intersection | В | Partial | \$1,686,000 |
| BB016 | Byron Bay Central | Construct 15m of shared path and upgrade 15m of footpath to shared path on eastern side of Kendall Street from Cavvanbah Street to foreshore shared path. Construct 70m of shared path connecting the multi use corridor and foreshore shared path behind Outrigger Bay Apartments | В | Yes | \$60,200 |
| BB017 | Byron Bay Central | Upgrade 195m of existing footpath to shared path near Byron Bay Surf Life Saving Club | В | Yes | \$96,500 |
| BB018 | Byron Bay Central | Construct 75m of new shared path across multi use corridor from new Butler Street shared path to laneway south of Byron Hot Bread Kitchen. Construct new crossing on nothern leg of Jonson Street/Byron Street intersection | В | Partial | \$60,600 |
| BB019 | Byron Bay Central | Construct 375m of new off-road cycle path (two-way) on eastern side of Middleton Street between Lawson Street and Carlyle Street. Construct new crossing on eastern leg of Marvell Street/Middleton Street intersection | В | No | \$180,800 |
| BB020 | Byron Bay Central | Construct 180m of new on-road separated cycle path (one-way) on northern side and 180m of new on- road separated cycle path (one-way) on southern side of Marvell Street between Middleton Street and Tennyson Street | В | No | \$106,200 |
| BB021 | Byron Bay Central | Construct 125m of new on-road separated cycle path (one-way) on northern side and 120m of new on- road | В | No | \$102,000 |
| BB022 | Byron Bay Central | Construct 385m of new shared path on western side of Massinger Street between Lawson Street and Marvell Street | В | Yes | \$232,200 |
| BB068 | Byron Bay Central | Construct new crossings on northern, eastern and southern legs of Lawson Street/Massinger Street intersection | В | No | \$90,000 |
| BB065 | Byron Bay South | Construct new crossings on the eastern side of Bangalow Road at Paterson Street, Cooper Street, Scott Street, Mackay Street, Mahogany Street and Ironbark Avenue | В | No | \$90,000 |
| BB066 | Byron Bay South | Construct new crossings across Bangalow Road south of Old Bangalow Road, on eastern leg of Bangalow Road/Arakwal Court intersection and across Broken Head Road near Byron Holiday Park | В | No | \$45,000 |
| BB072 | Byron Bay South | Construct new crossing on western side of Bangalow Road at Constellation Close, Keats Street and Oakland Court. Construct new crossings on eastern and southern legs of Bangalow Road/Wollumbin Street intersection and eastern | В | No | \$105,000 |




| SP003 | Suffolk Park | Construct 30m of new shared path on northern side of Broken Head Road/Beech Drive (south) intersection east of existing footpath. Upgrade 40m of existing footpath to shared path on northern side of Beech Drive west of Broken Head Road/Beech Drive (south) intersection. Construct 70m of new shared path on northern side of Beech Drive west | В | Partial | \$166,600 |
|-------|--------------------|---|---|---------|-------------|
| SP014 | Suffolk Park | Construct new crossing across residential access street on eastern side of Broken Head Road | В | No | \$30,000 |
| BA006 | Bangalow | Construct 30m of new shared path on southern side of Corlis Crescent between multi use corridor and Rankin Drive, 70m of new shared path from Bangalow Showgrounds to Rankin Drive, 25m of new shared path from multi use corridor to Bangalow Road near Robinson Street and 30m of new shared path from multi use corridor to Raftons | В | Partial | \$154,200 |
| BA007 | Bangalow | Construct 450m of new on-road separated cycle path (two-way) on eastern side of Granuaille Road. Construct 10m of new shared path between Granuaille Road and Campbell Street. Construct new crossing on the eastern leg of the Granuaille Road/Leslie Street intersection and new crossing across Granuaille Road | В | Partial | \$171,000 |
| BA008 | Bangalow | Construct 220m of mixed traffic (cycle street) on Station Street between multi use corridor and Deacon Street | В | No | \$65,700 |
| BA009 | Bangalow | Construct 220m of mixed traffic (cycle street) on Deacon Street between Lismore Road and Station Street. Construct new crossing on northern leg of Lismore Road/Station Street intersection | В | No | \$80,700 |
| BA010 | Bangalow | Construct 90m of new shared path on eastern and southern sides of Ashton Street and Bangalow Road north of Deacon Street. Construct 35m of new shared path on southern side of Bangalow Road as underpass of Bangalow | В | Partial | \$140,400 |
| BA026 | Bangalow | Construct 760m of new shared path on northern side of Lismore Road between Rifle Range Road and Deacon Street. Construct new crossing on the western leg of the Lismore Road/Granuaille Road intersection and the southern leg of | В | Partial | \$552,700 |
| OS004 | Ocean Shores et al | Construct 100m of new shared path on western side of Orana Road between Wirree Drive and Langi Place. Construct 125m of new shared path on eastern side of Orana Road south from Langi Place. | В | Partial | \$150,600 |
| OS005 | Ocean Shores et al | Upgrade 805m of existing footpath to shared path on southern side of Rajah Road between Brunswick Valley Way and Miram Place. Upgrade 255m of existing footpath to shared path on eastern side of Rajah Road north of Miram | В | Yes | \$528,000 |
| OS006 | Ocean Shores et al | Construct 425m of new shared path on southern side of Orana Road between Warrambool Road and Yengarie Way. Construct new crossings on southern, eastern and western legs of Orana Road/Warrambool Road intersection. Construct new crossings on southern and western legs of Orana Road/Yengarie Way intersection | В | Partial | \$360,000 |
| OS007 | Ocean Shores et al | Construct 1,395m of new shared path on southern side of Orana Road between Warrambool Road and existing | В | Partial | \$853,800 |
| OS008 | Ocean Shores et al | shared nath north of Kuringai Way. Ungrade existing crossing on southern leg of Orana Road/Brunswick Valley Way Construct 2,350m of new shared path on eastern side of Balemo Drive between Orana Road and Brunswick Valley Way (parth). Construct new grassing on parthern leg of Balemo Drive intersection near padastrian (grade bridge to | В | Partial | \$1,426,200 |
| OS009 | Ocean Shores et al | Wav (north). Construct new crossing on northern leg of Balemo Drive intersection near pedestrian/cvcle bridge to Construct 1,390m of new on-road cycle lane (one-way) on western side and 1,370m of new on-road cycle lane (one- way) on eastern side of Brunswick Valley Way south from Orana Boad | В | No | \$690,000 |
| OS010 | Ocean Shores et al | Construct 485m of new on-road cycle lane (one-way) on southern side of Wilfred Street between Brunswick Street and Pacific Motorway underpass and 380m of new on-road cycle lane (one-way) on eastern side of Brunswick Valley | В | Partial | \$851,400 |
| OS011 | Ocean Shores et al | Construct 450m of new shared path on western side of Shara Boulevard north of Palmer Avenue. Construct 120m of new shared nath on western side of Shara Boulevard south of Palmer Avenue | В | Yes | \$340,800 |
| OS012 | Ocean Shores et al | Construct 190m of new shared path on southern side of Orana Road east of Yengarie Way. Construct 375m of new shared nath on eastern side of Yengarie Way/Raiah Road south from Orana Road. Ungrade 205m of existing footnath | В | Yes | \$441,600 |
| BH005 | Brunswick Heads | Construct 135m of new mixed traffic (shared zone) on Brunswick Terrace between Mullumbimbi Street and Fingal Street | В | Yes | \$266,000 |
| BH006 | Brunswick Heads | Construct 800m of new on-road separated cycle path (one-way) on western side of Tweed Street between Fawcett Street and Teven Street and 650m of new on-road separated cycle path (one-way) on eastern side of Tweed Street between Fawcett Street and Short Street. Construct new crossings on each leg of the Tweed Street/Nana Street. | В | No | \$705,600 |
| BH007 | Brunswick Heads | Construct 1,245m of new shared path on eastern and southern side of Park Street/The Terrace/Tweed Street/Old Pacific Highway south of Fingal Street | В | Yes | \$748,200 |
| BH008 | Brunswick Heads | Construct 150m of new shared path on eastern side of Old Pacific Highway north of Bayside Way. Construct 295m of new shared path on northern side of Bayside Way east of Old Pacific Highway. Construct 180m of new shared path on eastern side of Old Pacific Highway between Bayside Way and Eucalyptus Lane | В | Yes | \$372,000 |
| BH011 | Brunswick Heads | Construct new crossing on South Beach Road east of Fingal Street pedestrian bridge | В | No | \$15,000 |
| MA001 | Main Arm | Upgrade 20m of existing footpath to shared path on northern side of Main Arm Road west of Blindmouth Road. Construct 130m of new shared path on northern side of Main Arm Road west of existing footpath west of Blindmouth Road. Construct 30m of new shared path on western side of Blindmouth Road north of Main Arm Road | В | Yes | \$104,200 |
| MU023 | Mullumbimby | Upgrade 465m of existing footpath to shared path between Tuckeroo Avenue and Azalea Street. Upgrade 50m of existing footpath to shared path between Hottentot Crescent and upgraded path | С | Yes | \$258,000 |
| | | | | | |



| MU024 | Mullumbimby | Construct 575m of new shared path on southern side of Main Arm Road between Chinbible Avenue and Hinterland Christian College. Construct new crossing on southern leg of Main Arm Road/Coral Avenue intersection and across | С | Partial | \$375,600 |
|-------|----------------|---|---|---------|--------------|
| MU025 | Mullumbimby | Upgrade 30m of existing footpath to shared path on northern side of Murwillumbah Road west of Casuarina Street | С | Yes | \$14,000 |
| MU029 | Mullumbimby | Construct 255m of mixed traffic (cycle street) on Mill Street between Gordon Street and Stuart Street | С | Yes | \$76,200 |
| MU031 | Mullumbimby | Construct 430m of mixed traffic (cycle street) on Station Street between Mill Street and Tincogan Street | С | Yes | \$128,400 |
| MU032 | Mullumbimby | Construct 130m of new shared path on northern side of Poinciana Street and 220m on eastern side of Morrison Avenue. Upgrade 120m of existing footpath to shared path on eastern side of Morrison Avenue | С | Yes | \$270,500 |
| MU033 | Mullumbimby | Construct 400m of new shared path on western side of Manns Road between Mullumbimby Road and end of Manns | С | Yes | \$240,000 |
| MU034 | Mullumbimby | Road Construct 795m of new shared path through community garden between Jubilee Avenue and Stuart Street | С | Yes | \$476,400 |
| MU036 | Mullumbimby | Construct 555m of new shared path on northern side of Azalea Street between Coolamon Avenue and end of Azalea | С | Yes | \$332,400 |
| MU037 | Mullumbimby | Construct 180m of new shared path on northern side of Azalea Street south of Coolamon Avenue. Construct 210m of new shared path (including bridge) across Brunswick River north of Coolamon Avenue | С | Yes | \$7,690,200 |
| MU038 | Mullumbimby | Construct 110m of new shared path between south of Kamala Court and Brunswick River. Construct | С | Yes | \$10,056,000 |
| MU039 | Mullumbimby | Construct 580m of new shared path and upgrade 135m of footpath to shared path along Brunswick River between Murwillumbah Road and Stuart Street | С | Yes | \$416,700 |
| MU040 | Mullumbimby | Construct 175m of new shared path on northern side of Mill Street between Stuart Street and Station Street | С | Yes | \$103,800 |
| MU041 | Mullumbimby | Construct 70m of new shared path along northern boundary of tennis courts on Jubilee Avenue to connect to existing shared path to the north | C | Yes | \$43,200 |
| MU042 | Mullumbimby | Construct 395m of mixed traffic (cycle street) along laneway (located between Dalley Street and Stuart Street) between Tincogan Street and Whian Street | C | Yes | \$794,000 |
| MU043 | Mullumbimby | Construct 240m of mixed traffic (shared zone) on Burringbar Street between Station Street and Dalley Street | С | Yes | \$480,000 |
| BB024 | Byron Bay West | Construct 445m of new shared path on northern side of Ewingsdale Road between Ewingsdale Road and Woodford Lane. Construct new crossing on western side of Ewingsdale Road/Byron Central Hospital access road intersection | С | Partial | \$297,000 |
| BB025 | Byron Bay West | Construct 995m of new shared path on western side of Centennial Circuit. Construct new crossing on northern leg of Bayshore Drive/Centennial Circuit (north) intersection | C | Partial | \$612,000 |
| BB026 | Byron Bay West | Construct 445m of new shared path on southern side of Grevillea Street between Bayshore Drive and Banksia Drive | С | Yes | \$268,200 |
| BB027 | Byron Bay West | Construct 205m of new shared path on western side of Julian Rocks Drive/northern side of Sunrise Boulevard | С | Yes | \$123,600 |
| BB028 | Byron Bay West | Upgrade 640m of existing footpath to shared path on eastern side of Bayshore Drive north from multi use corridor | С | Yes | \$321,000 |




| BB029 | Byron Bay West | Construct 20m of new shared path from Sunrise Boulevard to Ti-Tree Place | С | Yes | \$12,000 |
|-------|-------------------|---|---|---------|-------------|
| BB053 | Byron Bay West | Construct 1,785m of new shared path on eastern side of McGettigans Lane south from Ewingsdale Road. Construct 455m of new shared path on Balraith Lane | С | Partial | \$1,376,400 |
| BB071 | Byron Bay West | Construct 1,760m of new on-road cycle lanes on the eastern side and 1,790m of new on-road cycle lanes on the western side of Parkway Drive | С | No | \$886,500 |
| BB030 | Byron Bay Central | Construct 175m of new shared path on eastern side of Kendall Street between multi use corridor and Shirley Street. Construct new crossing on eastern leg of Ewingsdale Road/Kendall Street intersection | С | Partial | \$120,600 |
| BB031 | Byron Bay Central | Construct 735m of new on-road separated cycle path (one-way) on northern side of Shirley Street east from Kendall Street | С | No | \$220,500 |
| BB032 | Byron Bay Central | Construct 685m of new on-road separated cycle path (one-way) on southern side of Shirley Street between Kendall Street and Wordsworth Street. Construct 180m of new off-road separated cycle path (one-way) on southern side of Shirley Street east from Wordsworth Street. | С | No | \$277,800 |
| BB033 | Byron Bay Central | Construct 85m of shared path between multi use corridor and Jonson Street/Browning Street intersection. Construct 50m of shared path between multi use corridor and Butler Street. Construct new crossings at Shirley Street/multi use | С | Partial | \$184,800 |
| BB034 | Byron Bay Central | Construct 135m of mixed traffic (shared zone) on Keesing Lane between Marvell Street and Carlyle Street | С | Yes | \$274,000 |
| BB035 | Byron Bay Central | Construct 95m of mixed traffic (shared zone) on Marvell Lane between Keesing Lane and Middleton Street | С | Yes | \$186,000 |
| BB036 | Byron Bay Central | Construct 135m of mixed traffic (shared zone) on Keesing Lane between Carlyle Street and Kingsley Street | С | Yes | \$260,000 |
| BB037 | Byron Bay Central | Construct 135m of mixed traffic (cycle street) on Middleton Street between Carlyle Street and Kingsley Street | С | No | \$40,800 |
| BB038 | Byron Bay Central | Construct 150m of mixed traffic (shared zone) on Middleton Lane between Kingsley Street and Ruskin Street | С | Yes | \$296,000 |
| BB039 | Byron Bay Central | Construct 535m of new on-road separated cycle path (one-way) on southern side of Lawson Street between Gilmore Crescent and Massinger Street | С | No | \$160,800 |
| BB040 | Byron Bay Central | Construct 875m of new on-road cycle lane (one-way) on northern side of lower Lighthouse Drive and western side Palm Valley Drive between new crossing and Marine Parade. Construct 890m of new on- road cycle lane (one-way) on | С | No | \$441,500 |
| BB041 | Byron Bay Central | Construct 150m of mixed traffic (cycle street) on Marvell Street west from Massinger Street | С | No | \$45,900 |
| BB042 | Byron Bay Central | Construct 120m of mixed traffic (cycle street) on Cowper Street between Marvell Street and Carlyle Street | С | No | \$38,700 |
| BB043 | Byron Bay Central | Construct 135m of mixed traffic (cycle street) on Cowper Street between Carlyle Street and Kingsley Street | С | No | \$41,100 |
| BB044 | Byron Bay Central | Construct 140m of mixed traffic (cycle street) on Cowper Street between Kingsley Street and Ruskin Street | С | No | \$41,400 |
| | | | | | |



| BB045 | Byron Bay Central | Construct 140m of mixed traffic (cycle street) on Cowper Street between Ruskin Street and Browning Street | С | No | \$41,700 |
|-------|-------------------|---|---|---------|-----------|
| BB046 | Byron Bay Central | Construct 205m of mixed traffic (cycle street) on Browning Street between Tennyson Street and Cowper Street | С | No | \$62,100 |
| BB047 | Byron Bay Central | Construct 215m of mixed traffic (cycle street) on Ruskin Street between Tennyson Street and Cowper Street | С | No | \$65,100 |
| BB048 | Byron Bay Central | Construct 230m of mixed traffic (cycle street) on Ruskin Street between Massinger Street and Cowper Street. Construct new crossings on each leg of the Cowper Street/Ruskin Street intersection | С | No | \$129,300 |
| BB049 | Byron Bay Central | Construct 220m of mixed traffic (cycle street) on Kingsley Street between Tennyson Street and Cowper Street | С | No | \$66,600 |
| BB050 | Byron Bay Central | Construct 235m of mixed traffic (cycle street) on Kingsley Street between Massinger Street and Cowper Street. Construct new crossings on each leg of the Cowper Street/Kingsley Street intersection | С | No | \$130,200 |
| BB051 | Byron Bay Central | Construct 1ew crossings on each eg of the cowber street/Kingsley street intersection Construct 220m of mixed traffic (cycle street) on Carlyle Street between Tennyson Street and Cowper Street | C | No | \$81,600 |
| BB052 | Byron Bay Central | Construct 235m of mixed traffic (cycle street) on Carlyle Street between Massinger Street and Cowper Street. Construct new crossings on each leg of the Cowper Street/Carlyle Street intersection | С | No | \$115,500 |
| BB054 | Byron Bay Central | Construct 730m of new shared path along Skinners Shoot Road/Gordon Street/Wordsworth Street/Burns Street/Butler Street. Upgrade 60m of existing footpath to shared path along Gordon Street | С | Yes | \$468,200 |
| BB055 | Byron Bay Central | Construct 835m of new shared path adjacent proposed Byron Bypass between existing Byron Street path and Browning Street | С | Yes | \$502,200 |
| BB056 | Byron Bay Central | Upgrade 160m of existing footpath to shared path east from Middleton Street (opposite Lateen Lane and behind Byron Bay Library) | С | Yes | \$80,000 |
| BB057 | Byron Bay Central | Construct 195m of new shared path from Middleton Street (opposite Byron Street) east through Sandhills | С | Yes | \$116,400 |
| BB058 | Byron Bay Central | Construct 120m of new shared path on eastern side of Tennyson Street north of Marvell Street. Construct 250m new shared path on western side of Gilmore Crescent south of Lawson Street. Construct new crossing on western leg of | С | Partial | \$237,000 |
| BB059 | Byron Bay Central | Construct 215m of new shared path on northern boundary of Byron Bay Recreational Grounds between Tennyson Street and Cowper Street and through Sandhills | С | Yes | \$130,200 |
| BB060 | Byron Bay Central | Construct 385m of new shared path on western boundary of Cowper Street road reserve between Marvell Street and Lawson Street. Construct new crossing across Lawson Street | С | Partial | \$247,200 |
| BB061 | Byron Bay Central | Construct 275m of new shared path through Sandhills to west opposite Kipling Street. Construct new | С | Partial | \$180,600 |
| BB062 | Byron Bay Central | Construct 435m of mixed traffic (cycle street) on Marine Parade west from Palm Valley Drive | С | No | \$130,500 |
| BB070 | Byron Bay Central | Construct new crossing on Jonson Street to connect into Mercato Shopping Centre | С | No | \$15,000 |
| BB063 | Byron Bay South | Construct 265m of shared path between multi use corridor and Bangalow Road (between Oakland Court and Cumbebin Park) and 70m of shared path from Bangalow Road to Wright Place. Construct new crossing across Bangalow Road | С | Partial | \$218,400 |
| SP004 | Suffolk Park | Construct 315m of new on-road separated cycle path (one-way) on western side of Broken Head Road between Beech Drive (north) and The Byron at Bryon resort | С | No | \$95,100 |
| | | | | | |



| SP005 | Suffolk Park | Construct 550m of new shared path on eastern side of Beech Drive. Upgrade 980m of existing footpath to shared path surrounding lake | С | Yes | \$819,500 |
|-------|--------------|---|---|---------|-------------|
| SP007 | Suffolk Park | Construct 55m of new shared path on eastern side of Dehnga Place between existing shared paths | С | Yes | \$31,800 |
| SP008 | Suffolk Park | Upgrade 90m of existing footpath between Broken Head Road and Redgum Place. Construct 150m of new shared path east of Beech Drive to existing paths parallel to Pepperbush Street. Construct 65m of new shared path east of existing paths parallel to Pepperbush Street. Upgrade 30m of existing footpath to shared path from Pepperbush | С | Yes | \$344,800 |
| SP009 | Suffolk Park | Construct 655m of mixed traffic (cycle street) on Alcorn Street north from Wareham Street | С | No | \$196,200 |
| SP010 | Suffolk Park | Construct 650m of mixed traffic (cycle street) on Alcorn Street between Wareham Street and Clifford Street | С | No | \$193,200 |
| SP012 | Suffolk Park | Construct 645m of mixed traffic (cycle street) on Armstrong Street between Wareham Street and Clifford Street | С | No | \$193,800 |
| BA011 | Bangalow | Construct 260m of new on-road cycle lane (one-way) on southern side of Bangalow Road west from Blackwood Crescent | С | No | \$65,750 |
| BA012 | Bangalow | Construct 200m of new shared path on northern side of Bangalow Road from Blackwood Crescent to existing recreational path at Bangalow sports fields. Upgrade 165m of existing footpath to shared path on northern side of Bangalow Road from Blackwood Crescent to existing vehicle entrance to Bangalow sports fields. Construct new | С | Partial | \$216,400 |
| BA013 | Bangalow | Upgrade 50m of existing footpath to shared path on eastern side of existing vehicle entrance to Bangalow sports fields | С | Yes | \$23,000 |
| BA014 | Bangalow | Upgrade 380m of existing footpath to shared path on northern/western side of Sansom Street from Rifle Range Road to Tristania Street | С | Yes | \$189,500 |
| BA015 | Bangalow | Construct 240m of new shared path on southern side of Tristania Street from intersection with existing nath to Rifle Range Road | С | Yes | \$144,000 |
| BA016 | Bangalow | Construct 225m of new shared path on western side of Rifle Range Road between Sansom Street and Tristania Street. Upgrade 95m of existing footpath to shared path on western side of Rifle Range Road between Tristania Street and Lismore Road | С | Yes | \$183,000 |
| BA017 | Bangalow | Upgrade 95m of existing footpath to shared path from proposed new shared path on southern side of Leslie Street west of Granuaille Road intersection and existing footpath on Leslie Street east of Granuaille Road intersection. Construct 145m of new shared path on southern side of Leslie Street east from Pattons Road shared | С | Yes | \$135,600 |
| BA018 | Bangalow | Construct 360m of new shared path along Byron Creek between Deacon Street (Station Street access) and existing path from Charlotte Street | С | Yes | \$216,000 |
| BA019 | Bangalow | Construct 215m of new shared path (including two bridges) across Byron Creek between Deacon Street and new shared path | С | Yes | \$5,895,400 |
| BA020 | Bangalow | Construct 580m of new shared path along Byron Creek between Deacon Street and west of Byron Creek bridge | С | Yes | \$348,000 |



| BA021 | Bangalow | Construct 685m of new shared path along Byron Creek between Byron Creek bridge and multi use corridor | С | Yes | \$411,000 |
|-------|--------------------|---|---|---------|--------------|
| BA022 | Bangalow | Construct 45m of new shared path (including bridge) across Byron Creek between Bangalow Showgrounds and sports fields | С | Yes | \$3,206,600 |
| BA023 | Bangalow | Construct 125m of new shared path on southern side of Bangalow Road west of Ballina Road. Construct new crossing on the southern leg of the Byron Bay Road/Ballina Road intersection | С | Partial | \$103,800 |
| BA027 | Bangalow | Construct new crossing on Rifle Range Road south of intersection with Raftons Road | С | No | \$45,000 |
| OS013 | Ocean Shores et al | Upgrade 230m of existing footpath to shared path on northern side of Kallaroo Circuit west from Shara Boulevard | С | Yes | \$116,000 |
| OS014 | Ocean Shores et al | Upgrade 585m of existing footpath to shared path on eastern side of Shara Boulevard between Kallaroo Circuit and Kolora Way. Upgrade existing crossing on eastern leg of Shara Boulevard/Kallaroo Circuit intersection | С | Partial | \$321,500 |
| OS015 | Ocean Shores et al | Construct 675m of mixed traffic (cycle street) on Helen Street between Kolora Way and Beach Avenue | С | No | \$203,700 |
| OS016 | Ocean Shores et al | Construct 2,010m of new shared path along Marshalls Creek between Bindaree Way and Brunswick Valley Way | С | Yes | \$1,207,200 |
| OS017 | Ocean Shores et al | Upgrade 240m of existing footpath to shared path on eastern side of The Esplanade north from Strand Avenue. Construct new crossing on northern leg of The Esplanade/Strand Avenue intersection | С | Partial | \$111,400 |
| OS018 | Ocean Shores et al | Construct 690m of new shared path on eastern side of Warrambool Road between Orana Road and Rajah Road | С | Partial | \$444,600 |
| OS019 | Ocean Shores et al | Construct 165m of new shared path between Gara Court and Marshalls Creek shared path | С | Yes | \$100,200 |
| OS020 | Ocean Shores et al | Construct 510m of new shared path on eastern side of Tweed Valley Way and northern side of Yelgun Road between | С | Yes | \$307,200 |
| OS021 | Ocean Shores et al | Construct 465m of new shared path (including bridge) east from Marshalls Creek shared path (behind Ocean Shores | С | Yes | \$15,289,000 |
| BH009 | Brunswick Heads | Upgrade 40m of existing footpath to shared path between Fawcett Street and Pandanus Court | С | Yes | \$20,000 |
| BH010 | Brunswick Heads | Construct 80m of mixed traffic (shared zone) on Tweed Street near caravan park | С | No | \$24,600 |
| BH012 | Brunswick Heads | Upgrade existing crossing on northern leg of Tweed Street/Short Street intersection | С | No | \$15,000 |
| BH013 | Brunswick Heads | Construct new crossing on eastern leg of Old Pacific Highway/Bayside Way intersection | С | No | \$30,000 |
| | | | | | |



| BH014 | Brunswick Heads | Construct 405m of new mixed traffic (shared zone) on Balun Lane between Tweed Street and Brunswick Terrace | С | Yes | \$810,000 |
|-------|-----------------|---|---|---------|-------------|
| FE001 | Federal | Construct 375m of new shared path around the hill on Federal Drive | С | Yes | \$226,200 |
| IT002 | Inter-town | Construct 5.9km of new off-road separated cycle path along Main Arm Road and consider options around how to utilise 1.4km of very low use Durrumbul Road, to connect Main Arm to Mullumbimby (total 7.3km) | С | No | \$2,970,000 |
| IT003 | Inter-town | Construct 95m of shared path from Ballina Road to Hinterland Way. Construct 4.7km of new on-road cycle lanes on both sides of Hinterland Way from new shared path to Byron Shire Council boundary | С | Partial | \$1,227,400 |
| IT004 | Inter-town | Construct 3.2km of on-road cycle lanes on both sides of Skinners Shoot Road between Byron Bay and Skinners Shoot | С | No | \$1,593,000 |
| IT005 | Inter-town | Construct 9.7km of off-road separated cycle path from Brunswick Heads to Byron Bay through Crown Lands utilising existing maintenance pathways | С | No | \$3,869,600 |
| IT007 | Inter-town | Construct 370m of mixed traffic on Eucalyptus Lane as part of the Mullumbimby to Brunswick Heads connection | С | No | \$110,700 |
| IT008 | Inter-town | Construct 6.8km of on-road cycle lane on the western side and 6.6km of on-road cycle lane on the eastern side of Broken Head Road between Suffolk Park and Byron Shire Council boundary | С | No | \$3,345,250 |
| IT010 | Inter-town | Construct 1655m of new shared path on Broken Head Reserve Road from Broken Head Road to Kings Beach carpark. Final alignment subject to consideration of other options to most appropriately connect Suffolk Park and Broken Head | С | Yes | \$994,200 |

